

Accepted Manuscript

Last Neanderthals in the warmest refugium of Europe:
Palynological data from Vanguard Cave

J.S. Carrión, J. Ochando, S. Fernández, R. Blasco, J. Rosell, M. Munuera, G. Amorós, I. Martín-Lerma, S. Finlayson, F. Giles, R. Jennings, G. Finlayson, F. Giles-Pacheco, J. Rodríguez-Vidal, C. Finlayson



PII: S0034-6667(18)30212-4
DOI: doi:[10.1016/j.revpalbo.2018.09.007](https://doi.org/10.1016/j.revpalbo.2018.09.007)
Reference: PALBO 4000
To appear in: *Review of Palaeobotany and Palynology*
Received date: 27 July 2018
Revised date: 30 August 2018
Accepted date: 5 September 2018

Please cite this article as: J.S. Carrión, J. Ochando, S. Fernández, R. Blasco, J. Rosell, M. Munuera, G. Amorós, I. Martín-Lerma, S. Finlayson, F. Giles, R. Jennings, G. Finlayson, F. Giles-Pacheco, J. Rodríguez-Vidal, C. Finlayson, Last Neanderthals in the warmest refugium of Europe: Palynological data from Vanguard Cave. *Palbo* (2018), doi:[10.1016/j.revpalbo.2018.09.007](https://doi.org/10.1016/j.revpalbo.2018.09.007)

This is a PDF file of an unedited manuscript that has been accepted for publication. As a service to our customers we are providing this early version of the manuscript. The manuscript will undergo copyediting, typesetting, and review of the resulting proof before it is published in its final form. Please note that during the production process errors may be discovered which could affect the content, and all legal disclaimers that apply to the journal pertain.

LAST NEANDERTHALS IN THE WARMEST REFUGIUM OF EUROPE: PALYNOLOGICAL DATA FROM VANGUARD CAVE

J.S. Carrión^{a,*} carrion@um.es, J. Ochando^a, S. Fernández^a, R. Blasco^b, J. Rosell^{c,d}, M. Munuera^e, G. Amorós^a, I. Martín-Lerma^f, S. Finlayson^g, F. Giles^h, R. Jenningsⁱ, G. Finlayson^g, F. Giles-Pacheco^j, J. Rodríguez-Vidal^k, C. Finlayson^g

^aDepartment of Plant Biology (Botany Area), Faculty of Biology, University of Murcia, Campus de Espinardo, 30100 Murcia, Spain

^bCentro Nacional de Investigación sobre la Evolución Humana (CENIEH), Paseo Sierra de Atapuerca 3, 09002 Burgos, Spain

^cArea de Prehistoria, Universitat Rovira I Virgili (URV), Avinguda de Catalunya 35, 43002, Tarragona, Spain

^dIPHES, Institut Català de Paleoecologia Humana i Evolució Social, C/ Marcel·lí Domingo s/n - Campus Sescelades URV (Edifici W3), 43007, Tarragona, Spain

^eDepartment of Agricultural Science and Technology, Polytechnic University of Cartagena, 30203 Cartagena, Spain

^fDepartment of Prehistory, Archaeology, Ancient History, Medieval History and Historiography, University of Murcia, 30071 Murcia, Spain

^gThe Gibraltar Museum, 18-20 Bomb House Lane, P.O. Box 939, Gibraltar

^hPalaeolithic Archaeology Unit, The Gibraltar Museum, 18-20 Bomb House Lane, Gibraltar

ⁱSchool of Archaeology, University of Oxford, Hayes House, 75 George Street, Oxford, OX1 2BQ, United Kingdom

^jGibraltar Caves Project, The Gibraltar Museum, 18-20 Bomb House Lane, Gibraltar

^kDepartament of Earth Sciences, Faculty of Experimental Sciences, University of Huelva, Campus del Carmen, Av. Tres de Marzo s/n, 21071, Huelva, Spain

*Corresponding author.

ACCEPTED MANUSCRIPT

Abstract

This paper presents pollen analyses on hyaena coprolites from Vanguard Cave, Gibraltar, with the aim of depicting the vegetation landscapes of the southern Iberian Neanderthals during the MIS 3. The Palaeolithic vegetation in the surroundings included pine, oak, juniper, *Pistacia*, and mixed woodlands, savannahs, riverine forest patches, heliophytic matorrals, rocky scrub with chamaephytes and hemicryptophytes, grasslands with heaths, shrubby grasslands, steppe-like saltmarshes, and littoral vegetation. We compare our results to those of previous palaeobotanical study in the adjacent Gorham's Cave providing data for the MIS 3 and MIS 2. Placing the palaeobotanical records of Vanguard and Gorham's Caves in European context, the southern coasts of Iberia emerge as the most thermic refugium of the Late Quaternary, which has important implications for existing arguments about the long survival of Neanderthals in the Iberian Peninsula.

Keywords: Neanderthals, human evolution, palynology, palaeoecology, Quaternary, coprolites, Gibraltar, Iberian Peninsula

1 Introduction

Pollen analysis has proven to be a valuable method in the reconstruction of the floristic and vegetational components of past ecosystems (Ritchie, 1995; Bennett and Willis, 2001; Birks, 2005), including the contexts of hominin evolution (García-Antón and Sáinz-Ollero, 1991; Carrión and Scott, 1999; Burjachs, 2001; Bonnefille et al., 2004; Finlayson and Carrión, 2007; Bonnefille, 2010; Carrión et al., 2011; Messenger et al., 2011; Bigga et al., 2015; McGee and DeMenocal, 2017). However, conventional polleniferous deposits (lakes and peat bogs) geographically close to hominin sites are rare, and palaeoecological reconstruction must therefore be based on archaeological sediments. The survival of pollen in these sediments is often unknown (Bottema, 1975; Davis, 1990; Coles and Gilbertson, 1994; Navarro et al., 2000, 2001; Carrión, 2002a). Within materials recovered from archaeological caves, rockshelters, and open-air palaeoanthropological sites, coprolites and other preserved food remains have played a crucial role in the history of Quaternary palynology (Davis and Anderson, 1987; Betancourt et al., 1989; Scott and Cooremans, 1992b; Scott and Vogel, 1992c; Scott, 1994; James and Burney, 1997; Akeret et al., 1999; Fernández-Jalvo, et al., 1999; Carrión et al., 1999b, 2000b, 2006; Alcover et al., 1999; Allen et al., 2000; Holmgren et al., 2001; Latorre et al., 2002; Hunt and Rushworth, 2005; Maher, 2006; Velázquez and Burry, 2012; De Porrás et al., 2017; Marais et al., 2015; Williams et al., 2018) and in particular, hyaena coprolites have been a common resource (Scott, 1987; Horwitz and Goldberg, 1989; Carrión et al., 2000a, 2001, 2004, 2008; González-Sampériz et al., 2003; Scott et al., 2004; Yll et al., 2006; Villa et al., 2010; Gatta et al., 2016; Daura et al., 2017).

This paper presents pollen analyses performed on hyaena coprolites from Vanguard Cave, Gibraltar, with the aim of depicting the vegetation landscapes of the

southern Iberian Neanderthals during the MIS 3 (c. 59-29 kya). A previous palaeobotanical study in the adjacent Gorham's Cave provided data for the MIS 3 and MIS 2 (c. 29-14 kya) (Carrión et al., 2008), and a comparison of the palaeoecological records from both sites is needed. For the purposes of this special issue, it should be emphasized that the Gibraltar peninsula hosts the last known populations of Neanderthals (Finlayson et al., 2006; Finlayson and Carrión, 2007) and more information of their palaeobotanical context is required.

2 The site: stratigraphy, chronology, faunal and archaeological records

Vanguard Cave lies at 36°7'17''N and 5°20'30''W in the Gibraltar promontory on the southern Iberian Peninsula. It forms the northern shoreline of the Strait of Gibraltar which connects the Mediterranean Sea with the Atlantic Ocean. Several caves, including Vanguard, Gorham's, Bennett's, Hyaena and Boat Hoist Caves, form a limestone complex at the present-day sea-level facing onto Governor's Beach (Fig. 1). Geomorphological studies demonstrate that the Gibraltar peninsula underwent tectonic uplifts and eustatic sea-level fluctuations during the Pleistocene, and it is now clear the cave complex formed in an emerged coastal shelf of upto 5 km, and contains deposits covering most of the MIS 5d-2 interval (Jiménez-Espejo et al., 2013; Rodríguez-Vidal et al., 2013).

Vanguard Cave has been archaeologically excavated over several seasons (Figs. 2, 3). The most extensive research was conducted in the 1990s and early 2000s by a team from the Natural History Museum, London, and the Gibraltar Museum as part of the Gibraltar Caves Project (see Barton et al., 2013 and references therein). This work focused on three major sections at different elevations of the Vanguard sedimentary sequence (Upper, Middle and Lower areas); without direct vertical continuity between

them. Starting in 2012, a new excavation project aimed to: (i) re-analyse the data and excavation contexts, to (ii) establish a continuous stratigraphy of the sedimentary deposits allowing for a long-term, open-area excavation.

Vanguard Cave contains ~17m of sedimentary deposits, mainly composed of massive, coarse-to-medium sands intermixed with tabular-to-lenticular units of silts and silty sands (Macphail and Goldberg, 2000; Doerschner et al., 2018). The sands from the uppermost ~5m of the sequence are inter-digitated with black clay layers showing phosphatisation (Fig. 4). The abundance of phosphates seems to be related to bird and bat guano (Macphail et al., 2013). So far, the most recent excavation has allowed researchers to define 24 stratigraphical levels in the uppermost ~5m of the profile (see details in Doerschner et al., 2018). A comparison of this stratigraphy with former frameworks (Macphail et al., 2013) is ongoing.

Pettitt and Bailey (2000) analysed seven samples and concluded that the deposits were either close to, or beyond the limits of the radiocarbon dating method. Their results were confirmed by the multi-grain OSL dating on three sediment samples with a chronology from 46 ± 3 ka to 112 ± 10 ka. A subsequent study using six multi-grain and one single-grain OSL age estimate, pointed to an earlier depositional age of MIS 5 (~74–133 ka) (Rhodes, 2012). Recent research has provided new OSL results based on fifteen samples collected from the uppermost ~5m of the newly excavated Vanguard Cave profile (Doerschner et al., 2018). This study indicates that sediment probably accumulated during the last sea-level highstand in MIS 5 until when the cave was completely filled ~43 ka (MIS 3).

Pioneering faunal analyses of the Vanguard sequence showed low variation in the macro-mammal assemblage, indicating environmental stability during the deposition period. The faunal assemblage from the central area was characterised by the presence

of ungulates, including ibex (*Capra pyrenaica*), red deer (*Cervus elaphus*) and wild boar (*Sus scrofa*), as well as marine mammals (Mediterranean monk seals *Monachus monachus* and dolphins *Delphinus delphis*, *Tursiops truncatus*) and carnivores (*Ursus arctos*) (Currant et al., 2013). Among the faunal fossils, it is worth mentioning the human-induced damage on a proximal phalanx and the scapula of a Mediterranean monk seal (Stringer et al., 2008). In addition to terrestrial and marine mammals, molluscan shells such as *Callista chione*, *Mytilus galloprovincialis*, *Acanthocardia tuberculata*, *Patella caerulea*, *Patella vulgare* and a few barnacles (*Balanus*), were also registered. The latest research in the upper part of the sedimentary sequence allowed for the observation of taxonomical and taphonomical differences between levels. The uppermost part of the profile (Levels 1–16) showed a predominance of small vertebrates, including Leporidae and birds. Many of the bones recovered were semi-articulated and showed no biostratigraphic modifications, which suggests they were introduced naturally into the cave.

The presence of coprolites and hyaena bones (especially at Level 5) indicates, on the other hand, the use of the cave as a carnivore den (Fig. 5). The human presence seems to be occasional in this part of the stratigraphy with only a few stone tools in Levels 5–6, 9–12 and 14–16 (Fig. 3). In contrast, Levels 17–24 show a higher proportion of lithics and human-induced damage on bones. Stone tools were recovered in Levels 18, 20 and 22, as well as cut-marks, evidence of burning, and intentional percussion notches on ungulate (ibex and red deer) bones to access the marrow. As in the uppermost levels, natural intrusions and perturbations in the form of burrows were detected at Level 19. One hyena bone was identified at Level 18, which together with a coprolite from Level 20, reaffirms the alternation of hominids and carnivores in the cave.

Barton (2013) attributed the lithic artefacts from the Upper and Middle areas of the cave to the Middle Palaeolithic techno-complex. The lithic assemblage showed only slight variation throughout the sequence, with small changes in the prevailing percentages of quartzite over finer-grained cherts. Limestone from the cave bedrock was also used for making tools, a circumstance suggesting a significant expeditious behaviour. For Barton (2013), the low density of lithics in the assemblage, as well as the limited diversity of raw materials, was concordant with a succession of short-term human occupations at the cave.

3 Material and methods

53 samples of minerogenic sediment from Vanguard Cave Levels 1 to 24 were palynologically sterile. This failure in pollen analysis is not surprising taking into account the sedimentary texture of the deposit, dominated by sands. The absence of pollen in sandy stratigraphies of caves is quite common (Carrión et al., 1999a).

In contrast to the sediment samples, 17 out of 32 coprolite samples from Levels 4, 5, and 6b (Table 1), were polleniferous, and the current study is based on these samples (Fig. 5). Taking into account the OSL data by Doerschner et al. (2018) on Levels 4-6, the pollen data from these coprolites conform to the 45-60 ka period approximately. Coprolites were externally pale brown to yellowish, and internally pale brown to White. Most were relatively hard, although not permineralised, and they sometimes broke easily. Their surface showed straight cracks, up to 3 cm in length, sometimes intersecting each other in the inner region, giving a polygonal appearance to the matrix. A denser cortex, probably related to the intestinal lubricant (Horwitz and Goldberg, 1989), was macroscopically visible from the inner region of the coprolite. Several specimens contained corroded fragments of partially digested prey bones.

In the laboratory, the coprolites were cut open with a steel spatula, and material from the centre was scraped out to minimize contamination from external surfaces, and weighed. Laboratory treatment was performed following conventional HF, HCl, KOH method (Carrión et al., 2013) and *Lycopodium clavatum* tablets containing a known quantity of spores were added to each sample to enable a calculation of pollen concentration. Pollen grains were concentrated by means of heavy-liquid flotation. Pollen diagrams were constructed using p-simpoll software (Bennett, 2000) (Figs. 6-8). Percentages of each taxon for each sample were based on a pollen sum excluding hydro-hygrophites and non-pollen microfossils.

Evergreen, deciduous, and cork-oak palynological types were discernible in most cases (Planchais, 1962; Carrión et al., 2000b), with the evergreen types predominant. We identified the occasional presence of maritime pine pollen (*Pinus pinaster*) (Fig. 6), although the pine pollen mostly belongs to a medium- (*P. pinea-halepensis*) to small-sized (*P. nigra-sylvestris*) morphotype (Carrión et al., 2000a). Fungal spores were not counted as they were largely sordariaceous ascospores, customarily occurring in fossil dung of different kinds (van Geel et al., 1989).

4 Palynological record and taphonomical remarks

Values of the total pollen concentration, the pollen sum, the number of pollen taxa, and the percentages of indeterminable pollen are shown in Table 1. The number of palynomorphs extracted from the coprolites ranges between 0 and 89601 grains/g. Pollen preservation was generally good, allowing reliable pollen identifications and frequencies of indeterminable grains averaging 4,8%. Pollen taxa diversity is high, with 70 types in total, and exceeding 20 types in most samples. Sample VANc7, dominated by *Pinus*, only has 4 different types, and its pollen concentration is the lowest (Table 1).

Despite the doubts it may arise on the palaeoecological value of this sample, we have decided to include it in this study because experimental studies on the pollen taphonomy of coprolites are still scarce, and therefore we do not wish to lose any potentially relevant information for future research.

The pollen-bearing coprolites of Vanguard Cave show several pollen dominants: *Pinus*, Poaceae, Chenopodiaceae, and *Quercus* (Figs. 6, 7). Other pollen taxa may reach relatively high values in some samples, such as *Pistacia lentiscus*, *Artemisia*, (e.g. VANc1-3, c8, c9), and Cichorioideae (VANc1, c8, c10) (Fig. 7). A diversity of trees, shrubs, and herbs is also visible. Broad-leaf trees include deciduous *Quercus*, *Quercus suber*, *Alnus*, *Betula*, *Castanea sativa*, *Corylus avellana*, *Juglans regia*, *Fraxinus*, *Salix*, *Ulmus*, and *Sorbus*. Mediterranean woody shrubs and trees include *Olea europaea*, *Phillyrea*, *Buxus*, *Coriaria*, *Myrica*, and *Rhamnus*. Among the conifers, we have identified *Abies*, *Taxus baccata*, *Pinus pinaster*, *Cedrus* and *Juniperus*. Xerothermophytes include *Maytenus europaeus*, *Withania frutescens*, *Calicotome*, and *Myrtus communis* (Fig. 6). Indicators of saline substrates (Chenopodiaceae, *Tamarix*, *Limonium*, *Nerium oleander*), and heliophytes such as Ericaceae, Asteroideae, Cistaceae, *Ephedra fragilis* (VANc1-c4, VANc10-c15), *E. nebrodensis* (VANc7-c8), are also present (Fig. 7). In lower frequencies but still common, are Genisteae, Brassicaceae, Lamiaceae, *Asphodelus*, *Centaurea*, and *Plantago* (Fig. 7). Non-pollen palynomorphs suggesting the ingestion of stagnant water by the hyaenas or their prey, or perhaps water transport into the cavity include *Mougeotia*, *Zygnema*, *Pseudoschizaea*, and acritarchs, and probably *Equisetum*, *Polypodium* and other pteridophyte spores (Fig. 7).

It is noteworthy that several groups of coprolites collected at the same depths showed differences in the pollen spectra. For example, VANc2, VANc3 and VANc4

are characterized by *Pinus*-Poaceae, Poaceae-Chenopodiaceae, and *Quercus*-*Pinus*-Chenopodiaceae, respectively; VANc8 is dominated by Poaceae, *Artemisia* and Cichorioideae while VANc9 records more pine and *Artemisia* (Figs. 6, 7). Although coprolite pollen samples are ordered stratigraphically, it is at first unlikely that the changes observed across the pollen diagram represent a diachronic sequence of palaeoecological events. These major differences between closely situated pollen samples might be reflecting different environments that coexisted within a patchy landscape mosaic that was visited by the hyenas rather than a temporal record of different vegetation stages. However, it cannot be discarded that the variation of pollen spectra below and above VANc11-VANc12 could be meaningful in terms of vegetation change: evergreen and deciduous *Quercus* are more frequent in the lower part, whereas *Pistacia*, *Olea*, Poaceae, *Artemisia*, and Cichorioideae increase in the upper part suggesting an opening of the landscape. In addition, *Pinus* is generally less frequent above VANc7, and Chenopodiaceae attains maximum values in VANc6 (Figs. 6, 7). The exclusive occurrence of the heliophytes *Calicotome*, *Myrtus*, *Buxus*, Apiaceae, Brassicaceae, *Bupleurum*, *Helianthemum*, Genisteae, *Hypericum*, Liliaceae, *Nerium oleander*, *Ononis*, Rubiaceae and Thymelaeaceae, from VANc-10 upwards (Figs. 6, 7), supports the occurrence of generally less forested environments. Likewise, the presence of *Ephedra nebrodensis* exclusively in VANc8 and VANc7 suggests not only more frequently open vegetation, but also climatic continentalization, and probably lower mean temperatures during the most recent accumulation of Level 5. This is a point that bears palaeoecological implications and shall be later discussed.

In the interpretation of coprolite pollen spectra, we need to take account of the variable behaviour of the animal that produced the coprolite. We know that hyaena coprolites produced *in situ* are likely to represent mosaic characteristics of landscapes in

physiographically heterogeneous territories (Scott et al., 2003). Spotted hyenas range in the Namib Desert following the distribution of freshwater pools (Skinner and van Aarde, 1980). Prey diet would be partially reflected in the abundance of grasses, and especially the high diversity of herbaceous types. Furthermore, experimental studies show that most pollen is collected during hyaena movements away from home sites, with the composition of the pollen spectra depending on the vegetation of the particular areas visited, which generally is rarely wider than 15 km and never more than 50 km from hyaena den (Scott, 1987; Scott and Brink, 1992a; Argant, 2004; Argant and Dimitrijevic, 2007).

Previous studies postulate that pollen may be incorporated into the hyaena coprolite (i) by ingestion of water, (ii) incidentally from the air, (iii) adhered to any item of the diet, (iv) by ingestion of vegetable matter, and (v) from the stomach contents of the prey. Determining the relative role of each is mostly speculative. Most hyaenas will try to eat almost everything, and subsist on a broad omnivorous diet including carrion, vegetable matter, mammals, and birds' eggs (Mills, 1989). However, when there is abundant supply, hyaenas seem to subsist primarily on meat, with a preference for large mammals. They are frequently primary defleshers (Kruuk, 1972). In this case, an important pollen source must be the stomach content of these large herbivores. This could be the case for coprolites with high pollen concentrations such as VANc9, VANc12, or VANc17 (Table 1). Prey may have consumed grass swards, which are excellent traps of regional pollen not influenced by the flowering season (Gutiérrez et al., 1998).

In general, coprolite pollen spectra may record occurrence of plant species that are seldom registered in pollen analysis of lacustrine, peaty, lagoonal, and marine sediments. Carrión (2002a) showed that dung pollen-spectra give the best reflection of

entomophilous-dominated vegetation in terms of occurrence of minor pollen taxa that are crucial for characterizing local floristic assemblages. This would apply to several taxa found in Vanguard, such as *Maytenus*, *Withania*, *Calicotome*, Genisteae, and *Asphodelus* (Figs 6, 7.). In fact, even the low frequencies of these pollen taxa may be linked to local abundance, as they are very poor dispersers (Carrión, 2002a).

5 Comparison between the pollen records of Vanguard and Gorham's Cave, and inferences about the last glacial vegetation of the Gibraltar Peninsula

Altogether, the pollen records of Vanguard and Gorham's (Levels III and IV) (Fig. 8) depict a glacial refugium for temperate trees, Mediterranean scrub, and especially Ibero-Maghrebian thermophytic formations. Although the chronology of both records has neither been finely, nor definitively established, it is clear that a great part of the MIS 4-2 dry-cold interval is captured (Carrión et al., 2008; Doerschner et al., 2018) without any relevant change in the composition of pollen assemblages. At most, if considering average values, we observe a slightly higher incidence of *Quercus*, Cistaceae, Ericaceae, and *Olea* in Gorham's, and of *Pistacia* and Chenopodiaceae in Vanguard. Considering the presence/absence of woody taxa, only a few are exclusive for Gorham's (e.g. *Frangula*, *Acer*, *Ilex*, *Arbutus*, *Viburnum*, *Prunus*) and Vanguard (e.g. *Withania*, *Abies*, *Myrica*, *Sorbus*, *Juglans*, *Nerium*), with both sites showing a considerably high rate of taxon coincidence (63%). All major taxa and those less frequent but with percentages higher than 5% are present in both pollen sequences.

Cave sediment from Gorham's Cave provided pollen for Levels IV and III, showing abundant *Pinus*, *Juniperus*, Ericaceae, Poaceae, Cistaceae, Asteraceae, *Artemisia*, and Chenopodiaceae (Fig. 8). These sediment pollen spectra are probably more post-depositionally biased than those derived from coprolites, where preservation

was more favourable allowing better pollen counts and palynological discrimination (Carrión et al., 2008). Macrobotanical remains from Gorham's help complete the picture. Charcoal (strobili and charred wood) confirms the local presence of *Pinus pinea*, *Juniperus*, *Pistacia lentiscus*, *Olea europaea*, *Erica*, Cistaceae, *Arbutus unedo*, and *Fraxinus*, among other minor components (Carrión et al., 2008). A preliminary inspection of macroscopic charcoal in Vanguard also showed *Pistacia*, and *Olea* (Ward et al., 2013).

According the aforementioned data, the Palaeolithic vegetation surrounding the Gibraltar Caves would include pine, oak, juniper, *Pistacia*, and mixed woodlands, savannahs (*sensu* Grove and Rackham, 2001), riverine forest patches, heliophytic matorrals, rocky scrub with chamaephytes and hemicryptophytes, grasslands with heaths, shrubby grasslands, and steppe-like saltmarshes and littoral vegetation.

Savannas with pine, oak and juniper, and perhaps other taxa (e.g. *Pistacia lentiscus*, *P. terebinthus*, *Castanea sativa*, *Olea europaea*, *Erica arborea*) in the arboreal layer may well have been widespread along the coastal shelf eastwards of the caves (Fig. 1). According present-day vegetation (Pérez and Bensusan, 2005), evergreen oak species such as *Quercus ilex/rotundifolia/coccifera* was prevalent. *Pinus pinea* was dominant in pine woodlands, and over coastal dunes, here accompanied of junipers.

Deciduous and mixed forests likely developed in the most humid enclaves, plausibly including a diversity of species like *Quercus faginea*, *Q. suber*, *Q. pyrenaica*, *Q. canariensis*, *Acer granatense*, *Ilex aquifolium*, *Corylus avellana*, *Betula celtiberica*, *Ulmus glabra*, *Fraxinus angustifolia*, *Sorbus domestica*, *Juglans regia*, *Castanea sativa*, *Erica arborea*, *Pistacia terebinthus*, *Phillyrea angustifolia*, *Viburnum tinus*, *Buxus sempervirens-balearica*, *Taxus baccata*, *Hedera helix*, *Ruscus hypophyllum*, and probably, although not represented in the pollen spectra, lauroid shrubs and ferns

(Cabezudo and Pérez Latorre, 2001). Most likely, these forests were widespread in the Pleistocene of the western mountains of the Gibraltar Strait facing North Africa.

Riparian forests possibly followed the courses of rivers and watercourses and ravines. Several species of *Salix*, *Fraxinus angustifolia*, *Populus alba*, *Alnus glutinosa*, and *Frangula alnus*, together with sedges like *Carex pendula*, are likely in these environments.

The abundance of chenopods in Vanguard is probably related with salt-marshes in the adjacent coastal shelf. Other pollen taxa represented in xero-halophytic communities of the littoral are *Tamarix*, *Withania*, *Frankenia*, *Plantago*, *Limonium*, *Nerium*, *Plantago*, and *Thymelaea*. Heliophytic shrublands likely were abundant with spiny and brush-like legumes (*Cytisus*, *Genista*, *Teline*, *Stauracanthus*), heaths (*Calluna*, *Erica*), and rock-roses (*Cistus*, *Halimium*, *Helianthemum*, *Fumana*).

The thermophilic character of the coastal communities is confirmed by the pollen occurrences of *Maytenus europaeus*, *Ephedra fragilis*, *Calicotome cf. villosa*, *Withania frutescens*, *Myrtus communis*, *Pistacia lentiscus*, and to a lesser extent, *Olea europaea*, *Phillyrea angustifolia-latifolia*, *Ephedra fragilis*, *Bupleurum cf. gibraltarium*, *Tamarix cf. africana*, and *Asphodelus cf. albus*.

The vegetation landscapes of Gibraltar did not experience meaningful changes between the Middle Palaeolithic (Gorham's level IV, Vanguard Levels 4-6) and Upper Palaeolithic periods (Gorham's level III) (Fig. 8). The Gibraltar region was a unique territory in its abundance and diversity of temperate and Mediterranean trees and shrubs during the MIS3 and the Last Glacial Maximum (LGM).

This point, of paramount importance from palaeoecological and biogeographical perspectives, is confirmed here by the occurrence of *Maytenus senegalensis*, which together with *Withania*, *Periploca*, *Calicotome*, *Osyris*, *Lycium*, and *Myrtus*, is also

found in southern (López-Sáez et al., 2007), and southeastern Spain during the cold late Pleistocene (Carrión et al., 1995b; Carrión et al., 2003b), indicating frost-free conditions. Beyond the indication of a warm climate in the region during the cold phases of the Upper Pleistocene, these findings give support to the ideas by Mota et al. (1996), and Cabezudo and Pérez-Latorre (2001), about the importance of the palaeotropical element in the composition of pre-anthropogenic shrub communities of the southeastern coastal mountains of Iberia. In Sierra de Gádor, Almería, such taxa like *Maytenus*, *Myrtus*, *Phillyrea* and *Buxus* parallel deciduous *Quercus* and the mesophytic forest optimum during the middle Holocene (Carrión et al., 2003b). *Maytenus senegalensis subsp. europaea* (Celastraceae), originally from tropical savannas, is today a Tertiary relict distributed in North Africa and the south of Spain (Málaga, Almería, Granada, and Murcia provinces), adapted to Mediterranean climates with a distinctly thermophilous character, forming part of coastal shrublands and inland not above 300 m a.s.l. (Díez-Garretas et al., 2005; Mendoza-Fernández et al., 2015). The species, vulnerable today, is not currently growing on Gibraltar (Galán de Mera et al., 2000).

6 Neanderthals surviving in the warmest refugium

Placing the palaeobotanical records of Vanguard and Gorham's Caves in European context, the southern coasts of Iberia emerge as the most thermic refugium of the Late Quaternary (Fig. 9, Table 2). The occurrence of warmth-loving plant communities during the MIS3 and the LGM in the extreme south of Iberia is supported by the Mediterranean pollen sequence of Bajondillo (Torremolinos, Málaga), which shows evergreen and deciduous *Quercus* accompanied by *Corylus*, *Fraxinus*, *Juglans*, *Pinus pinaster*, *Olea*, *Phillyrea*, *Myrtus*, *Lycium*, *Pistacia*, and significantly, the thermophytes *Withania frutescens*, *Cosentinia vellea*, and *Selaginella denticulata* (López-Sáez et al.,

2007). Charcoal fragments, pine cone remains, and pine kernel shells in Nerja Cave show the presence of three pine species in the coast of Málaga during the Upper Palaeolithic between c. 24 000 and 17 500 BP: *Pinus pinea*, *Pinus nigra* and *Pinus halepensis*, with the first predominant, and the Aleppo pine appearing from the Solutrean onwards (Badal, 1998). Together with pine, charcoal remains of *Quercus*, *Juniperus*, *Cistus*, *Rhamnus-Phillyrea*, *Prunus*, and *Sorbus-Crataegus* have been found (Badal, 1998). In the southeastern Spanish coast, pollen spectra of mesothermophilous taxa have been recovered from Middle Palaeolithic deposits of Cueva Pernerias (Carrión et al., 1995a), and Sima de las Palomas (Walker, 2001; Carrión et al., 2003b). These show abundant *Quercus* and *Oleaceae*, and frequent presence of thermophytes (*Myrtus*, *Erica arborea*, *Pistacia*, *Buxus*, *Periploca*, *Maytenus*, *Osyris*, *Withania*, *Lycium*, *Calicotome*, *Ephedra fragilis*, *Cosentinia vellea*, *Selaginella denticulata*, *Ruta*).

The plant record, however, is only a part of the evidence. The Gibraltar Peninsula is a puzzling geological ecotone ranging from acidic sands to highly alkaline rocks which would generate high ecological diversity analogous to the current Doñana National Park in southwestern Spain (Rodríguez-Vidal et al., 2013). The impressive record of vertebrates includes thermophilous herpetofauna (*Pelobates cultripres*, *Hyla meridionalis*, *Pleurodeles waltl*, *Testudo hermanni*, *Mauremys leprosa*, *Tarentola mauritanica*, *Acanthodactylus erythrurus*, *Coluber hippocrepis* (Gleed-Owen, 2001; Finlayson and Carrión, 2006), avifauna from multiple biotopes (Cooper, 1999; Sánchez-Marco, 2004; Finlayson, 2006), with an important contribution of savannah species, representation of thermo- to oromediterranean belts, and dry to hyperhumid ombrotypes, as well as species indicative of high productivity in the coastal shelf. There are no substantial differences between the bird assemblages recovered from Middle and Upper Palaeolithic horizons (Carrión et al., 2008).

Among the mammals, it is important to note the total absence of cold fauna, such as woolly mammoth *Mammuthus primigenius*, and woolly rhinoceros *Coelodonta antiquitatis* (Finlayson, 2004). *Oryctolagus cuniculus*, *Capra pyrenaica* and *Cervus elephus* are abundant among the mammals, together with minor occurrences of *Sus scrofa*, *Bos primigenius*, *Equus caballus*, and *Stephanorhinus hemitoechus* (Currant, 2001; Finlayson, 2006). Among the carnivores, the most common are Iberian lynx (*Lynx pardina*), wild cat (*Felis sylvestris*), spotted hyaena (*Crocuta crocuta*), leopard (*Panthera pardus*), wolf (*Canis lupus*), brown bear (*Ursus arctos*) and monk seal (*Monachus monachus*).

Several faunal analyses support the view that thermicity was a crucial factor in the maintenance of this biodiversity stronghold. By applying the Mutual Climatic Range method on the amphibian and reptile assemblages, Blain et al. (2013) presented quantitative data on the terrestrial climatic conditions throughout the latest Pleistocene sequence of Gorham's Cave. Inferred mean annual temperatures were about 1.6-1.8 °C lower than present-day in this region, while winters would have been slightly colder and summers similar to today. Mean annual precipitation was slightly lower, but according to the Aridity Index of Gaussen there were only four dry months during the latest Pleistocene as opposed to five dry months today during the summer. In sum, the climate was still semi-arid, and thermo-Mediterranean.

The Neanderthal palaeoecology described for Vanguard fits into a pattern that could be widely generalized to other *Homo* species. Finlayson et al. (2011) provided a quantitative reconstruction by using a database of *Homo* occupation sites with associated bird fossils from the Palaearctic region. An inspection of the frequencies of habitat categories showed a close association between human occupation and wetland sites, including lakes, lagoons and marshes. There is a clear association between *Homo*

and ecologically rich, semi-open savannah-type ecotonal and mosaic landscapes, such as shown in Gibraltar.

The geological setting, and the topography in particular, is a determinant factor for this ecological scenario. Bailey and King (2011) used field and remote sourced imagery from Africa and the Red Sea region to investigate the relationship of active tectonics and complex topography with archaeological and fossil material. They concluded that geologically dynamic regions, despite their potential for catastrophic events, will favour the creation and maintenance of mosaic habitats through time. It follows that coastlines will be ecologically attractive to humans. The coastal zones, doubtless, would have been a corridor for past human expansion (Bailey et al., 2008; Stringer et al., 2008). In the case of Vanguard and Gorham's, the location of the caves was surely influential. In the Gibraltar Peninsula a total of 8 sites, either with Neanderthal fossils or their Mousterian lithics, have been discovered. Gorham's and Vanguard Caves are currently at sea level, but during MIS 3 faced an emerged coastal shelf with the shoreline as far as 5 km away at times, and sea level remaining on average 80 m below the present level (Siddall et al., 2003; Rodríguez-Vidal et al., 2013). From all the above, it is not surprising that Gibraltar, a tectonically active area, may have represented a refugial territory for Neanderthals during the cold stages of the Pleistocene, and indeed it seems predictable that the progressive Neanderthal extinction followed a clear continental to oceanic direction, ending in southern Iberia (Finlayson, 2008; Carrión et al., 2008).

The conclusion by Carrión et al. (2011), showing that the appearance of evolutionary novelties within hominins and long permanence of populations is concentrated in regions of highest worldwide biological diversity, is also pertinent. It was assumed that the current areas occupied by hotspots are the remnants of larger

territories that have been functioning like engineers of plant and animal diversity over the entire Quaternary and probably long before (Kikvidze and Ohsawa, 2001; Carrión et al., 2006). The Horn of Africa hotspot and its southern fringes in Kenya and Tanzania, together with southern Africa, would have embraced most of the earliest occurrences for genera and species of fossil hominins. Within the western Palaearctic, the Caucasus and the Mediterranean Region were very significant in this respect. The key factors activating evolutionary change may have been geological instability, and a shifting physiographical heterogeneity in association with high biodiversity and ecological interaction.

These palaeoenvironmental considerations have important implications for existing arguments about the long survival of Neanderthals in the Iberian Peninsula (Carrión, 2004; Stewart, 2005; Finlayson and Carrión, 2007; Jiménez-Espejo et al., 2007). Neanderthals lived here in a singularly diverse environment. Former revisions of the palaeoecological data for the Iberian and European Pleistocene (Carrión et al., 2008, 2013; González-Sampériz et al., 2010) show that the southern coasts of Iberia are unique in showing the co-existence of thermo-, meso-, and supramediterranean plant and animal species, including dry and humid, forested and treeless biotopes. In addition, the most thermophilous plant taxa (*Maytenus*, *Calicotome*, *Withania*, *Periploca*, *Osyris*, *Olea*, *Pistacia*) only co-occur in the southernmost fossil sites in coastal areas extending from Murcia to Gibraltar.

7 Evolutionary and ecological remarks

One of the issues on which more ink has been poured into the scientific literature on human evolution has been that of Neanderthal extinction. So far in this paper, we have conciously avoided discussing this matter because the data from Vanguard do not add

substantial evidence. However, it is singular that neither its origin nor Neanderthals' long survival have excited the imagination of the researchers as the disappearance of a species (Finlayson, 2010, 2014). Clearly, the Neanderthals disappeared in a cold context, but one that was especially marked by having great climatic variability at the end of the MIS3 or beginning of the LGM (Finlayson and Carrión, 2006, 2007; Jiménez-Espejo et al., 2007). At this moment we are faced with a monumental problem of scale in the interpretation of the process and in the temporal definition of the patterns. This problem has generated much confusion and, in some forums, interpretations based on the neo-Darwinian tradition of competitive exclusion between species. The idea that our species would have a clear biological and cultural superiority over the Neanderthals is part of the traditional paleoanthropological culture (Banks et al., 2008, Gilpin et al., 2016), but perhaps we are mixing problems of cultural transit, biological transitions (in a taxonomic sense) and paleoenvironmental models in a somewhat prejudiced way.

The Neanderthal occupations of the southern coast of the Iberian Peninsula provide an excellent record for the species and, in particular, they provide strong evidence for its long survival, regardless the current discussion about the best method for radiocarbon dating of the last Neanderthal sites (Wood et al., 2013; Higham, 2014; Zilhao et al., 2017). In this regard we note that no site within the southern Iberian coastal refugium has been redated. The interpretation of southern highland sites and others falling firmly within the central Iberian tablelands as representative of the topographically-rich southern Iberian Peninsula, is naïve and incorrect. It does not refute the overwhelming existence of a glacial refugium of great significance to many species along the coastal strip of southern Iberia. The geological, floristic and faunal repertoire is of outstanding richness and suggests coastal platforms occupied by a vegetation mosaic with an extensive biome of "Mediterranean savannah". The

Neanderthals who occupied this coastal environment were omnivorous, ambush hunters, including among their prey marine animals and numerous birds (Finlayson and Carrión, 2006, 2007). It is evident that they had a deep knowledge of the environment in which they lived. In the same way, we now know that they decorated themselves with feathers (Finlayson et al., 2012), made ornaments (Welker et al., 2016), painted on the walls of the caves (Rodríguez-Vidal et al., 2014; Hoffman et al., 2018), and carried out organized, knowledgeable, and caring healthcare (Spikins et al., 2018). Perhaps the cognitive revolution that brought us to the evolutionary theatre is nothing more than a historical contingency (Gould, 2002).

The extinction of Neanderthals and its connection with the arrivals of Modern Humans to western Europe is not yet clear, and the old debate continues about whether climate changes, assimilation into genetic pool (Zilhao et al., 2010) or competition with Modern Humans played the pivotal role in driving Neanderthals to disappearance. Wolf et al. (2018) have studied a high-resolution loess record from the Upper Tagus Basin in central Spain, and demonstrated that the Neanderthal abandonment of inner Iberian territories 42 kyr ago coincided with the development of hostile environmental conditions, while archaeological evidence testifies that this desertion took place regardless of modern humans' activities. Plausibly the process is heterogeneous both temporal and spatially and would cause an episodic fragmentation of the great western Palaeartic metapopulation of the species (Finlayson, 2010). In this context, the work by Kolodny and Felman (2017) introduces an alternative to the old dialectics: a neutral model of evolution in which Neanderthal replacement was determined by repeated migration of modern humans from Africa into Eurasia, followed by random species drift.

Whatever the case, while there is no new paleoanthropological linked to firm chronological evidence, our species cannot be considered as a direct cause of the extinction of the last Neanderthal populations, simply because there is no evidence of cohabitation in the regions where Neanderthals showed exceptional survival, such as in southern Iberia. Here, in the far south, the Neanderthals disappeared thousands of years before the first Modern Humans arrived and Modern Humans arrived late, with the representative cultures of the earliest Modern Humans in Europa being absent altogether (Finlayson et al., 2004, 2006, 2008; Fernández et al., 2007). It should be stressed that, as a species and in the context of human evolution, the Neandertals had a particularly long biological existence, because they formed part of the Middle Pleistocene faunal community, reaching the end of the Upper Pleistocene, disappearing with one of the most climatically critical episodes in Earth's climate history.

The biological realities at this time seem genealogically more promiscuous and the geneticists have arrived at a precious moment to help us understand that there was much more gene flow (successful reproductions) than was assumed among all hominin populations investigated. The most unexpected result of the eastern localities comes from the hand of ancient DNA (both mitochondrial and nuclear) and suggests that there was a different human population (the Denisovans) that lived in Siberia at the same time as the Neanderthals and also at the time when these went extinct (Krause et al., 2010). Moreover, Denisovan sequences of mitochondrial DNA obtained from the same site are more diverse than those known to Neanderthals (Stringer and Barnes, 2015). In addition there were other species in Eurasia before (*H. erectus*, *H. floresiensis*, *H. heidelbergensis*), but the relationship with Neanderthals and Denisovans may not be known until we have old DNA from these species. It is also true that Neanderthals, Denisovans and other species hybridized (Varki, 2016). In the first discovery of an

ancient- human hybrid, Slon et al. (2018) have reported the genome from an individual who had a Neanderthal mother and a Denisovan father. There are also “ghost species”, species for which we do not have bone records. We also know that there are Neanderthal and Denisovan genes that continue to be expressed in the immune systems of our species (Dannemann et al., 2016; Deschamps et al., 2016). In the DNA of Europeans and Asians there is up to 4% of Neanderthal DNA. Perhaps, therefore, talk about the Neanderthal extinction at this point has become frivolous.

These results reveal just how little we know about recent human evolution. From the monotonic Modern Human-Neanderthal scenario, recent results are revealing the complexity of the situation in the Pleistocene. Yet, instead of humbly accepting the huge gaps that must still exist we tweak the narratives to incorporate the new results, disregarding the lack of evidence of phenotypic variation which single fossils cannot provide nor indeed our inadequacy at providing fossil ancestor-descendant sequences with such limited material.

A major part of the problem has been the inability to situate palaeoanthropological and archaeological results in ecological context, so critical to presenting a solid base for human behaviour and evolution. This paper shows, by providing a detailed botanical perspective of the environments in which the Gibraltar Neanderthals lived, just how crucial such information is. To obtain such a detailed record of Neanderthal vegetation habitats and their changes (or lack of) through time is admittedly rare but this should not mean that we can gloss over such important contextual data in sites that are deficient in this respect. Unfortunately, the treatment of Iberian and other sites for purposes of dating as though they existed in an ecological vacuum, has only served to return us to the errors of the past. The simple and unrealistic linear Modern Human replacement of Neanderthals in Europe is being revisited from

the microscopic perspective of those who seek to understand the phenomenon from the reductionist perspective of a detailed date provided by a piece of bone or charcoal. Such information is only useful if placed in a firm ecological context of the kind presented in this paper.

So it is usual to look at the morphological variation of fossils in the mirror of biology and the technological variation of tools in that of culture. But there is some overlap and the tools could be under some genetic control in the same way that the morphological variation could reflect a certain degree of plasticity, not necessarily a taxonomic essence. The Neanderthal, like the other species, is a fortunate and highly unlikely evolutionary accident that forms a terminal part of the rugged estuary with which we could iconograph the evolution of humans and their relatives.

Acknowledgements

This work was supported by the Ministerio de Economía y Competitividad [grant numbers CGL-BOS-2012-34717 and CGL-BOS 2015-68604]; Fundación Séneca [grant numbers 19434/PI/14], and the Gibraltar Museum. Lara Carrión helped with the English.

References

- Agustí, B., Alcalde, G., Burjachs, F., Juan-Muns, N., Oller, J., Ros, M.T., Rueda, J.M., 1987. El yacimiento del Paleolítico Medio de la Cueva 120 (Garrotas, Catalunya). Primeros resultados. *Cuaternario y Geomorfología* 1, 1-13.
- Akeret, Ö., Haas, J.N., Leuzinger, U., Jacomet, S., 1999. Plant macrofossils and pollen in goat/sheep faeces from the Neolithic lakeshore settlement Arbon Bleiche 3, Switzerland. *Holocene* 9, 175-182.
- Alcover, J.A., Pérez-Obiol, R., Yll, E.I., Bover, P., 1999. The diet of *Myotragus balearicus* Bate 1909 (Arctiodactyla: Caprinae), an extinct bovid from the Balearic Islands: evidence from coprolites. *Biological Journal of the Linnean Society* 66, 57-74.
- Allen, J.R.M., Huntley, B., Watts, W.A., 1996. The vegetation and climate of northwest Iberia over the last 14,000 yr. *Journal Quaternary Science* 11, 125-147.
- Allen, V., Head, L., Medlin, G., Witter, D., 2000. Palaeoecology of the Gap and Coturaundee ranges, western New South Wales, using stick-nest rat (*Leporillus* sp.) (Muridae) middens. *Austral Ecology* 25, 333-343.
- Aranbarri, J., González-Sampériz, P., Valero-Garcés, B., Moreno, A., Gil-Romera, G., Sevilla-Callejo, M., García-Prieto, E., Di Rita, F., Mata, M.P., Morellón, M.,

- Magri, D., Rodríguez-Lázaro, J. y Carrión, J.S., 2014. Rapid climatic changes and resilient vegetation during the Lateglacial and Holocene in a continental region of south-western Europe. *Global and Planetary Change* 114, 50-65.
- Argant, J., 2004. Le gisement pliocène final de Saint-Vallier (Drôme, France): palynologie. *Geobios* 37, 81-90.
- Argant, J., Dimitrijevic, V., 2007. Pollen analyses of Pleistocene hyaena coprolites from Montenegro and Serbia. *Geoloski anali Balkanskog poluostrva* 68, 73-80.
- Arrizabalaga, A., Altuna, J., Areso, P., Falguères, C., Iriarte, M.J., Mariezkurrena, K., Pemán, E., Ruiz-Alonso, M., Tarrío, A., Uriz, A., Vallderdu, J., 2004. Retorno a Lezetxiki (Arrasate, País Vasco): nuevas perspectivas de la investigación. In: Santonja, M., Pérez-González, A., Machado, M.J. (Eds.), *Geoarqueología y conservación del patrimonio*. ADEMA, España, pp. 20-26.
- Aubry, T., Brugal, J.Ph., Chauvière, F.X., Figueiral, I., Moura, M.H., Plisson, H., 2001. Modalités d'occupations au Paléolithique supérieur dans la grotte de Buraca Escura (Redinha, Pombal, Portugal). *Rev. Portuguesa de Arqueologia* 4, 19-46.
- Aura, E., Carrión, Y., Estrelles, E., Pérez, G., 2005. Plant economy of hunter–gatherer groups at the end of the last Ice Age: plant macroremains from the cave of Sta. Maira (Alacant, Spain), ca 12000-9000 BP. *Vegetation History and Archaeobotany* 14, 542-550.

- Aura, E., Jordá, J.F., Pérez, M., Rodrigo, M.J., Badal, E., Guillem, G., 2002. The far south: the Pleistocene–Holocene transition in Nerja cave (Andalucía, Spain). *Quaternary International* 93, 19-30.
- Badal, E., 1991. La vegetación durante el Paleolítico Superior en el País Valenciano y Andalucía: Resultados antracológicos. *Arqueología medioambiental a través de los macrorrestos vegetales*. Madrid. Ayuntamiento de Madrid. Área de Medioambiente. Aula de Ecología.
- Badal, E., 1998. Interés económico del pino piñonero para los habitantes de la Cueva de Nerja. In: Sanchidrián, J.L., Simón, M.D. (Eds.), *Las culturas del Pleistoceno Superior en Andalucía*. Patronato de la Cueva de Nerja, Málaga, pp. 287-300.
- Badal, E., Carrión, J.S., 2001. Del glaciar al interglaciar: los paisajes vegetales a partir de los restos carbonizados hallados en las cuevas de Alicante. In: Villaverde, V. (Ed.), *De neardentales a cromañones*. Universitat de Valencia, *El inicio del doblamiento en las tierras valencianas*, pp. 21-44.
- Bailey, G.N., King, G.C.P., 2011. Dynamic landscapes and human dispersal patterns: tectonics, coastlines, and the reconstruction of human habitats. *Quaternary Science Reviews* 30, 1533-1553.
- Bailey, G.N., Carrión, J.S., Fa, D.A., Finlayson, C., Finlayson, G., Rodríguez-Vidal, J., 2008. The coastal shelf of the Mediterranean and beyond: corridor and refugium

for human populations in the Pleistocene. *Quaternary Science Reviews* 27, 2095-2099.

Banks, W.E., d'Errico, F., Townsend Peterson, A., Kageyama, M., Sima, A., Sánchez-Goñi, M.F., 2008. Neanderthal Extinction by Competitive Exclusion. *PLOS ONE* 3, e3972. <http://doi.org/10.1371/journal.pone.0003972>

Barton, R.N.E., 2013. The lithic artefact assemblages of Vanguard Cave. In: Barton R.N.E., Stringer, C., Finlayson, C. (Eds.), *Neanderthals in Context: A Report of the 1995-1998 Excavations at Gorham's and Vanguard Caves, Gibraltar*. Oxford University School of Archaeology. Institute of Archaeology, University of Oxford, Oxford. Monograph 75, 243-252.

Barton, R.N.E., Stringer, C.B., Finlayson, J.C., (Eds.), 2013. *Neanderthals in Context: A Report of the 1995-1998 Excavations at Gorham's and Vanguard Caves, Gibraltar* 75, Oxford, Oxford University. School of Archaeology.

Bennett, K.D., 2000. Psimpoll and pscomb: computer programs for data plotting and analysis. Available on the internet at <http://www.kv.geo.uu.se/software.html>

Bennett, K.D., Willis, K.J., 2001. "Pollen". In: Smol, J.P., Birks, H., John, B., Last, W.M. (Eds.), *Tracking Environmental Change Using Lake Sediments. Volume 3: Terrestrial, algal, and siliceous indicators*. Dordrecht: Kluwer Academic Publishers. pp. 5-32.

- Betancourt, J.L., Van Devender, T.R., Martin, P.S., 1989. Packrat middens: the last 40,000 years of biotic change. University of Arizona Press. Tucson.
- Bigga, G., Schoch, W.H., Urban, B., 2015. Paleoenvironment and possibilities of plant exploitation in the Middle Pleistocene of Schöningen (Germany). Insights from botanical macro-remains and pollen. *Journal of Human Evolution* 89, 92-104.
- Birks, H.J.B., 2005. Fifty years of Quaternary pollen analysis in Fennoscandia 1954-2004. *Grana* 44, 1-22.
- Blain, H.A., Gleed-Owen, C.P., López-García, J.M., Carrión, J.S., Jennings, R., Finlayson, G., Finlayson, C., Giles-Pacheco, F., 2013. Climatic conditions for the last Neanderthals: herpetofaunal record of Gorham's Cave at Gibraltar. *Journal of Human Evolution* 64, 289-299.
- Boessenkool, K.P., Van Gelder, M.J., Brinkhuis, H., Troelstra, S., 2001. Distribution of organic-walled dinoflagellate cysts in surface sediments from transects across the Polar Front offshore southeast Greenland. *Journal of Quaternary Science* 16, 661-666.
- Bonnefille, R., 2010. Cenozoic vegetation, climate changes and hominid evolution in Tropical Africa. *Global and Planetary Change* 72, 390-411.

- Bonnefille, R., Potts, R., Chalié, F., Jolly, D., Peyron, O., 2004. High-resolution vegetation and climate change associated with Pliocene *Australopithecus afarensis*. *Proceedings of the National Academy of Sciences* 101, 12125- 12129.
- Bottema, S., 1975. The interpretation of pollen spectra from prehistoric settlements (with special attention to Liguliflorae). *Palaeohistoria* 17, 17-35.
- Bout-Roumazeilles, V., Combourieu-Nebout, N., Peyron, O., Cortijo, E., Landais, A., Masson-Delmotte, V., 2007. Connection between South Mediterranean climate and North African atmospheric circulation during the last 50,000 yr BP North Atlantic cold events. *Quaternary Science Reviews* 26, 3197-3215.
- Burjachs, F., 1990. Evolució de la vegetació i paleoclimatologia des de fa més de 85.000 anys a la regió d'Olot. Anàlisi pollínica del Pla de l'Estany (Sant Joan les Fonts, La Garrotxa). *Vitrina* 5, 40-46.
- Burjachs, F., 1993. Paleopalinología del Paleolítico superior de la Cova de L'Arbreda (Serinyà, Catalunya). In: Fumanal, M.P., Bernabeu, J. (Eds.), *Estudios sobre Cuaternario. Asociación Española para el Estudio del Cuaternario*, Valencia, pp. 149-157.
- Burjachs, F., 2001. Paleoecología del *Homo antecesor*: palinología de las unidades TD5, 6 y 7 de la Gran Dolina de Atapuerca (Burgos, Spain). *XXII Jornadas de la Sociedad Española de Paleontología*, pp. 365-372.

- Burjachs, F., Julià, R., 1994. Abrupt climate changes during the last glaciation based on pollen analysis of the Abric Romani, Catalonia, Spain. *Quaternary Research* 42, 308-315.
- Burjachs, F., Allué, E., 2003. Palaeoclimatic evolution during the last glacial cycle at the NE of the Iberian Peninsula. In: Ruiz-Zapata, B., Dorado, M., Valdeolmillos, A., Gil- García, M.J., Bardají, T., Bustamante, I., Martínez, I. (Eds.), *Quaternary Climatic Changes and Environmental Crises in the Mediterranean Region*. Ministerio de Ciencia y Tecnología and INQUA, Alcalá de Henares, pp. 191-200.
- Cabezudo, B., Pérez-Latorre, A.V. 2001. New data on the thermophile vegetation in the eastern coast of Málaga (Spain). *Acta Botanica Malacitana* 26, 229-40.
- Carrión, J.S., 1992a. Late Quaternary pollen sequence from Carihuela Cave, Southern Spain. *Review of Palaeobotany and Palynology* 71, 37-77.
- Carrión, J.S., 1992b. A palaeoecological study in the western Mediterranean area. The Upper Pleistocene pollen record from Cova Beneito (Alicante, Spain). *Palaeogeography, Palaeoclimatology, Palaeoecology* 92, 1-14.
- Carrión, J.S., 2002. Patterns and processes of Late Quaternary environmental change in a montane region of southwestern Europe. *Quaternary Science Reviews* 21, 2047–2066.

- Carrión, J.S., 2004. The use of two pollen records from deep sea cores to frame adaptive evolutionary change for humans: a comment on “Neanderthal extinction and the millennial scale variability of OIS3” by F. d’Errico and M.F. Sánchez-Goñi. *Quaternary Science Reviews* 23, 1217-1219.
- Carrión, J.S., Dupré, M., 1996. Late Quaternary vegetational history at Navarrés. Eastern Spain. A two core approach. *New Phytologist* 134, 177-191.
- Carrión, J.S., Scott, L., 1999. The challenge of pollen analysis in palaeoenvironmental studies of hominid beds. the record from Sterkfontein Caves. *Journal of Human Evolution* 36, 401-408.
- Carrión, J.S., van Geel, B., 1999. Fine-resolution Upper Weichselian and Holocene palynological record from Navarrés (Valencia, Spain) and a discussion about factors of Mediterranean forest succession. *Review of Palaeobotany and Palynology* 106, 209–236.
- Carrión, J.S., Dupré, M., Fumanal, M.P., Montes, R., 1995a. A palaeoenvironmental study in the semiarid south-eastern Spain: the palynological and sedimentological sequence at Perneras Cave (Lorca, Murcia). *Journal of Archaeological Science* 22, 355–367.
- Carrión, J.S., Munuera, M., Dupré, M. 1995b. Estudios de Palinología arqueológica en el sureste ibérico semiárido. *Cuaternario y Geomorfología* 9, 17–31.

- Carrión, J.S., Munuera, M., Navarro, C., 1998. Palaeoenvironmental reconstructions of cave sediments on the basis palynology: an example from Carihuela Cave (Granada). *Review of Palaeobotany and Palynology* 99, 17-31.
- Carrión, J.S., Munuera, M., Navarro, C., Burjachs, F., Dupré, M., Walker, M.J., 1999. The palaeoecological potencial of pollen records in caves: the case of Mediterranean Spain. *Quaternary Science Reviews* 18, 1061–1073.
- Carrión, J.S., Scott, L., Vogel, J.C., 1999. Twentieth-century changes in montane vegetation in the eastern Free State, South Africa, derived from palynology of hyrax dung middens. *Journal of Quaternary Science*, 14, 1-16.
- Carrión, J.S., Brink, J.S., Scott, L., Binneman, J.N.F., 2000a. Palynology of Pleistocene hyena coprolites from Oyster Bay, southeastern Cape coast, South Africa: the palaeo-environment of an open-air Howieson's Poort occurrence. *South African Journal of Science* 96, 449-453.
- Carrión, J.S., Scott, L., Huffman, T., Dreyer, C., 2000b. Pollen analysis of Iron Age cow dung in southern Africa. *Vegetation History and Archaeobotany* 9, 239-249.

- Carrión, J.S., Riquelme, J.A., Navarro, C., Munuera, M., 2001. Pollen in hyaena coprolites reflects late glacial landscape in southern Spain. *Palaeogeography, Palaeoclimatology, Palaeoecology*, 176, 193-205.
- Carrión, J.S., Sánchez-Gómez, P., Mota, J.F., Yll, R., Chaín, C., 2003a. Holocene vegetation dynamics, fire and grazing in the Sierra de Gádor, southern Spain. *The Holocene* 13, 839–849.
- Carrión, J.S., Yll, E.I., Walker, M.J., Legaz, A., Chaín, C., López, A., 2003b. Glacial refugia of temperate, Mediterranean and Ibero-North African flora in south-eastern Spain: new evidence from cave pollen at two Neanderthal man sites. *Global Ecology and Biogeography* 12, 119–129.
- Carrión, J.S., Yll, R., Riquelme, J.A., González, P. 2004. Perspectivas del análisis polínico de coprolitos y otros depósitos biogénicos útiles en la inferencia paleoambiental. In: *Miscelanea en Homenaje a Emiliano Aguirre. Volumen II: Paleontología*, Museo Arqueológico Regional, Alcalá de Henares, pp. 129-140.
- Carrión, J.S., Scott, L., Marais, E., 2006. Environmental implications of pollen spectra in bat droppings from south-eastern Spain and potential for palaeoenvironmental reconstructions. *Review of Palaeobotany and Palynology* 140, 175-186.
- Carrión, J.S., Scott, L., Arribas, A., Fuentes, N., Gil-Romera, G., Montoya, E., 2007. Pleistocene landscapes in central Iberia inferred from pollen analysis of hyena coprolites. *Journal of Quaternary Science* 22, 191-202.

- Carrión, J.S., Finlayson, C., Fernández, S., Finlayson, G., Allué, E., López-Sáez, A., López-García, P., Fuentes, N., Gil, G., González-Sampériz, P., 2008. A coastal reservoir of biodiversity for Upper Pleistocene human populations: palaeoecological investigations in Gorham's Cave (Gibraltar) in the context of the Iberian Peninsula. *Quaternary Science Reviews* 27, 2118–2135.
- Carrión, J.S., Rose, J., Stringer, C., 2011. Early human evolution in the western Palearctic: ecological scenarios. *Quaternary Science Reviews* 30, 1281-1295.
- Carrión, J.S., (Ed.) et al., 2013. *Paleoflora Ibérica: Plioceno-Cuaternario*, 2 vols. Ministerio de Economía y Competitividad, Madrid. Universidad de Murcia y Fundación Séneca, Murcia.
- Coles, G.M., Gilbertson, D.D., 1994. The airfall-pollen budget of archaeologically important caves: Creswell Crags, England. *Journal of Archaeological Science* 21, 735-755.
- Comboureu-Nebout, N., Londeix, L., Baudin, F., Turon, J.L., von Grafenstein, R., Zahn, R., 1999. Quaternary marine and continental paleoenvironments in the western Mediterranean (Site 976, Alboran Sea): palynological evidence. In: Zahn, R., Comas, M.C., Klaus, A. (Eds.), *Proceedings of the Ocean Drilling Program: Scientific Results*, 161, pp. 457-468.

- Combourieu-Nebout, N., Turón, J.L., Zahn, R., Capotondi, L., Londeix, L., Pahnke, K., 2002. Enhanced aridity and atmospheric high-pressure stability over the western Mediterranean during the North Atlantic cold events of the past 50 k.y. *Geological Society of America* 30, 863-866.
- Combourieu-Nebout, N., Peyron, O., Dormoy, I., 2009. Rapid climatic variability in the west Mediterranean during the last 25000 years from high resolution pollen data. *Climate of the Past Discussions* 5, 671-707.
- Cooper, J.H., 1999. Late Pleistocene avifaunas of Gibraltar and their palaeoenvironmental significance. Ph.D. Thesis, Royal Holloway College, University of London.
- Currant, A.P., 2001. A review of the Quaternary mammals of Gibraltar. In: Stringer, C.B., Barton, R.N.E., Finlayson, C. (Eds.), *Neanderthals on the edge*. Oxbow Books, Oxford, pp. 201-206.
- Currant, A.P., Fernández-Jalvo, Y., Price, C., 2013. The large mammal remains from Vanguard Cave. In: Barton, R.N.E., Stringer, C.B., Finlayson, J.C. (Eds.), *Neanderthals in Context: A Report of the 1995-1998 Excavations at Gorham's and Vanguard Caves, Gibraltar*, Oxford University Press, Oxford, pp. 236-239.
- Dannemann, M., Andres, A.M., Kelso, J., 2016. Introgression of Neandertal – and Denisovan – like Haplotypes Contributes to Adaptive Variation in Human Toll-like Receptors. *The American Journal of Human Genetics* 98, 22-33.

- Daura, J., Sanz, M., Allué, E., Vaquero, M., López-García, J.M., Julià, R., Ortiz, E., Sánchez Marco, A., Skinner, A.R., Domenech, R., Martinell, J., Arnold, L.J., Carrión, J.S., 2017. Cova del Coll Verdaguer (Cervelló, Barcelona): the palaeoenvironmental reconstruction of the MIS 3 based on a terrestrial archive and the implications for the last Neanderthals's landscape in the Mediterranean coast of the Iberian Peninsula. *Quaternary Science Reviews* 177, 34-56.
- Davis, O.K., 1990. Caves as sources of biotic remains in arid western North America. *Palaeogeography, Palaeoclimatology, Palaeoecology* 76, 331-348.
- Davis, O.K., Anderson, R.S., 1987. Pollen in packrat (*Neotoma*) middens: pollen transport and the relationship of pollen to vegetation. *Palynology* 11, 185-198.
- De Porras, M.E., Maldonado, A., Latorre, C., Betancourt, J.L., 2017. Late Quaternary environmental dynamics in the Atacama Desert reconstructed from rodent midden pollen records. *Journal of Quaternary Science* 32, 665-684.
- Deschamps, M., Laval, G., Fagny, M., Itan, Y., Abel, L., Casanova, J.L., Patin, E., Quintana-Murci, L., 2016. Genomic Signatures of Selective Pressures and Introgression from Archaic Hominins at Human Innate Immunity Genes. *The American Journal of Human Genetics* 98, 5-21.

- Díez-Garretas, B., Asensi, A., Rivas-Martínez, S., 2005. The communities of *Maytenus senegalensis* subsp. *Europaeus* (Celastraceae) in the Iberian Peninsula. *Lazaroa* 26, 83-92.
- Doerschner, N., Fitzsimmons, K.E., Blasco, R., Finlayson, G., Rodríguez-Vidal, J., Rosell, J., Hublin, J.J., Finlayson, C., 2018. Chronology of the Late Pleistocene archaeological sequence at Vanguard Cave, Gibraltar: Insights from quartz single and multiple grain luminescence dating. *Quaternary International* (0). <https://doi.org/10.1016/j.quaint.2018.02.020>. (In Press, Corrected Proof).
- Dupré, M., 1988. Palinología y paleoambiente. Ph.D. Thesis, Nuevos datos españoles. Servicio de Investigación Prehistórica. Diputación provincial de Valencia. Serie de Trabajos Varios 84, Valencia.
- Dupré, M., Fumanal, M.P., Martínez Gallego, J., Pérez-Obiol, R., Roure, J.M., Usera, J., 1996. The Laguna de San Benito (Valencia, Spain): palaeoenvironmental reconstruction of an endorheic system. *Quaternaire* 7, 177-186.
- Elhaï, H., 1966. Deux gisements du Quaternaire moyen. Bruges (Sud-Ouest de France). Bañolas (Catalogne). *Bulletin de l'Association Française de l'Etude du Quaternaire* 6, 69-78.
- Fernández, S., Fuentes, N., Carrión, J.S., González-Sampériz, P., Montoya, E., Gil, G., Vega-Toscano, G., Riquelme, J.A., 2007. The Holocene and Late

Pleistocene pollen sequence of Carihuela Cave, southern Spain. *Geobios* 40, 75-90.

Fernández-Jalvo, Y., Scott, L., Denys, C., 1999. Taphonomy of pollen associated with predation. *Palaeogeography, Palaeoclimatology, Palaeoecology* 149, 271-282.

Figueiral, I., 1993. Cabeço de Porto Marinho: une approche paléoécologique. Premiers résultats. In: Fumanal, M.P., Bernabeu, J. (Eds.), *Estudios sobre Cuaternario. Medios Sedimentarios. Cambios ambientales. Habitat humano*, Valencia, pp. 167-172.

Figueiral, I., Terral, J.F., 2002. Late Quaternary refugia of mediterranean taxa in the Portuguese Estremadura: charcoal based palaeovegetation and climatic reconstruction. *Quaternary Science Reviews* 21, 549-558.

Finlayson, C., 2008. On the importance of coastal areas in the survival of Neanderthal populations during the Late Pleistocene. *Quaternary Science Reviews* 23-24, 2246-2252.

Finlayson, C., 2010. *The humans who went extinct. Why Neanderthals died out and we survived*. Oxford University Press, Oxford.

Finlayson, C., 2014. *The improbable primate. How water shaped human evolution*. Oxford University Press, Oxford.

- Finlayson, C., Carrión, J.S., 2006. Neandertales y humanos modernos en ecosistemas mediterráneos. In: Carrión, J.S., Fernández, S., Fuentes, N. (Eds.), *Paleoambientes y Cambio Climático*. Quaderna. Fundación Séneca, Agencia Regional de Ciencia y Tecnología, Murcia.
- Finlayson, C., Carrión, J.S., 2007. Rapid ecological turnover and its impact on Neanderthal and other human populations. *Trends in Ecology and Evolution* 22, 213-222.
- Finlayson, C., Fa, D., Finlayson, G., Giles Pacheco, F., Rodríguez Vidal, J., 2004. Did moderns kill off the Neanderthals? A reply to d'Errico and Sánchez Goñi. *Quaternary Science Reviews* 23, 1205-1216.
- Finlayson, C., Giles Pacheco, F., Rodríguez-Vidal, J., Fa, D., Gutiérrez, J.M., Santiago, A., Finlayson, G., Allué, E., Baena, J., Cáceres, I., Carrión, J.S., Fernández-Jalvo, Y., Gleed-Owen, P., Jiménez Espejo, F.J., López, P., López Sáez, J.A., Riquelme, J.A., Sánchez Marco, A., Giles Guzmán, F., Brown, K., Fuentes, N., Valarino, C., Villalpando, A., Stringer, C.B., Martínez Ruíz, F., Sakamoto, T. 2006. Late survival of Neanderthals at the southernmost extreme of Europe. *Nature* 443, 850-853.
- Finlayson, C., Carrión, J.S., Brown, K., Finlayson, G., Sánchez-Marco, A., Fa, D., Rodríguez-Vidal, J., Fernández, S., Fierro, E., Bernal-Gómez, M., Giles-Pacheco, F., 2011. The *Homo* habitat niche: using the avian fossil record to

depict ecological characteristics of Palaeolithic Eurasian hominins. *Quaternary Science Reviews* 30, 1525-1532.

Finlayson, C., Brown, K., Blasco, R., Rosell, J., Negro, J.J., Bortolotti, G.R., Sánchez Marco, A., Giles Pacheco, F., Rodríguez Vidal, J., Carrión, J.S., Fa, D.A., Rodríguez Llanes, J.M., 2012. Correction: Birds of a Feather: Neanderthal Exploitation of Raptors and Corvids. *PLOS ONE* 7(10): 10.1371/annotation/5160ffc6-ec2d-49e6-a05b-25b41391c3d1.

Finlayson, G., 2006. Climate, vegetation and biodiversity. A multiscale study of the South of the Iberian Peninsula. Unpublished thesis, Anglia Ruskin University, Cambridge.

Finlayson, G., Finlayson, C., Giles Pacheco, F., Rodríguez-Vidal, J., Carrión, J.S., Recio, J.M., 2008. Caves as archives of ecological and climatic changes in the Pleistocene. The case of Gorham's Cave, Gibraltar. *Quaternary International* 181, 55-63.

Fletcher, W.J., Sánchez-Goni, M.F., 2008. Orbital- and sub-orbital-scale climate impacts on vegetation of the western Mediterranean basin over the last 48,000 yr. *Quaternary Research* 70, 451-464.

Fletcher, W.J., Boski, T., Moura, D., 2007. Palynological evidence for environmental and climatic change in the lower Guadiana valley, Portugal, during the last 13,000 years. *The Holocene* 17 (4), 479-492.

- Florschütz, F., Menéndez-Amor, J., Wijmstra, T.A., 1971. Palynology of a thick Quaternary succession in southern Spain. *Palaeogeography, Palaeoclimatology, Palaeoecology* 10, 233-264.
- Galán de Mera, A., Cortés, J.E., Sánchez-García, I., 2000. La vegetación del Peñón de Gibraltar. *Acta Botánica Malacitana* 25, 107-130.
- García-Antón, M., Sainz-Ollero, H., 1991. Pollen records from the middle Pleistocene Atapuerca site (Burgos, Spain). *Palaeogeography, Palaeoclimatology, Palaeoecology* 85, 199-206.
- Gatta, M., Sinopoli, G., Giardini, M., Giaccio, B., Hajdas, I., Pandolfi, L., Bailey, G., Spikins, P., Rolfo, M.F., Sadori, L., 2016. Pollen from Late Pleistocene hyena (*Crocuta crocuta spelaea*) coprolites: an interdisciplinary approach from two Italian sites. *Review of Palaeobotany and Palynology* 233, 56-66.
- Gil-García, M.J., Dorado, M., Valdeolmillos, A., Ruiz-Zapata, M.B., 2002. Late-glacial and Holocene palaeoclimatic record from Sierra de Cebollera (northern Iberian Range, Spain). *Quaternary International* 93, 13-18.
- Gilpin, W., Feldman, M.W., Aoki, K., 2016. An ecocultural model predicts Neanderthal extinction through competition with modern humans. *Proceedings of the National Academy of Sciences* 113, 2134-2139.

- Giralt, S., Burjachs, F., Roca, J.R., Julià, R., 1999. Late Glacial to Early Holocene environmental adjustments in the Mediterranean semi-arid zone of the Salines playa-lakes (Alacante, Spain). *Journal of Paleolimnology* 21, 449-460.
- Gleed-Owen, C.P., 2001. A preliminary report of the late Pleistocene amphibians and reptiles from Gorham's Cave and Vanguard Cave, Gibraltar. *Herpetological Journal* 11, 167-170.
- Gómez-Lobo, A., 1993. Historia de la vegetación durante los últimos 15.000 años en los Picos de Urbión (Soria) en base al análisis polínico. Ph.D. Thesis, Facultad de Ciencias, Universidad de Alcalá, 173 pp.
- Gómez-Orellana, L., 2002. El último ciclo glaciar interglaciar en el Litoral del NW Ibérico: Dinámica climática y paisajística. Ph.D. Thesis, Escola Politécnica Superior, Universidade de Santiago de Compostela.
- Gómez-Orellana, L., Ramil-Rego, P., Muñoz-Sobrino, C., Rodríguez-Guitián, M., 2001. Análisis polínico y cronológico de los depósitos pleistocenos de Moucide (Cangas de Foz, Lugo) y Río Boó (Muras, Lugo). In: Fombella Blanco-Castro, M.A., Fernández González, D., Valencia Barrera, R.M. (Eds.), *Palinología: Diversidad y Aplicaciones*, pp. 153-160.

- Gómez-Orellana, L., Ramil-Rego, P., Muñoz-Sobrino, C., 2007. The Würm in NW Iberia, a pollen record from Area Longa (Galicia). *Quaternary Research* 67, 438-452.
- González-Sampériz, P., Montes, L., Utrilla, P., 2003. Pollen in hyena coprolites from Gabasa Cave (northern Spain). *Review of Palaeobotany and Palynology* 12, 7-15.
- González-Sampériz, P., Valero-Garcés, B.L., Carrión, J.S., Peña-Monné, J.L., García-Ruiz, J. M., Martí-Bono, C., 2005. Glacial and Lateglacial vegetation in northeastern Spain: new data and a review. *Quaternary International* 140, 4-20.
- González-Sampériz, P., Valero-Garcés, B.L., Moreno, A., Jalut, G., García-Ruiz, J.M., Martí- Bono, C., Delgado-Huertas, A., Navas, A., Otto, T., Dedoubat, J.J., 2006. Climate variability in the Spanish Pyrenees during the last 30,000 yr revealed by the El Portalet sequence. *Quaternary Research* 66, 38-52.
- González-Sampériz, P., Valero-Garcés, B.L., Moreno, A., Morellón, M., Navas, A., Machín, J., Delgado-Huertas, A., 2008. Vegetation changes and hydrological fluctuations in the Central Ebro Basin (NE Spain) since the Late Glacial period: saline lake records. *Palaeogeography, Palaeoclimatology, Palaeoecology* 259, 157-181.

- González-Sampériz, P., Leroy, S.A.G., Carrión, J.S., Fernández, S., García-Antón, M., Gil-García, M.J., Uzquiano, P., Valero-Garcés, B., Figueiral, I., 2010. Steppes, savannahs, forests and phytodiversity reservoirs during the Pleistocene in the Iberian Peninsula. *Review of Palaeobotany and Palynology* 162, 427-457.
- González-Sampériz, P., Aranbarri, J., Pérez-Sanz, A., Gil-Romera, G., Moreno, A., Leunda, M., Sevilla-Callejo, M., Corella, J.P., Morellón, M., Oliva, B. y Valero-Garcés, B., 2017. Environmental and climate change in the southern Central Pyrenees since the Last Glacial Maximum: A view from the lake records. *Catena* 149, 668-688.
- Gould, S.J., 2002. The structure of the evolutionary theory. Belknap Press, Harvard.
- Grove, A.T., Rackham, O., 2001. The Nature of Mediterranean Europe. Yale University Press, New Haven and London.
- Gutiérrez, A., Díez, M.J., Carrión, J.S., 1998. Primeros datos sobre la deposición de polen actual en el Parque Natural de los Alcornocales, Cádiz, a través de la evaluación de cepellones de gramíneas. In: Fombella, M.A. (Ed.), *Actas XII Simposio APLE*, León, pp. 118.
- Higham, T., 2014. The timing and spatiotemporal patterning of Neanderthal disappearance. *Nature* 512, 306-309.
- Hoffmann, D.L., Standish, C.D., García-Díez, M., Pettitt, P.B., Milton, J.A., Zilhão, J., Alcolea-González, J.J., Cantalejo-Duarte, P., Collado, H., de Balbín, R., Lorblanchet, M., Ramos-Muñoz, J., Weniger, G.Ch., Pike, A.W.G., 2018. U-Th

dating of carbonate crusts reveals Neandertal origin of Iberian cave art. *Science* 359, 912-915.

Holmgren, C.A, Betancourt, J.L., Rylander, K.A., Roque, J., Tovar, O., Zeballos, H., Linares, E., Quade, J., 2001. Holocene vegetation history from fossil rodent middens near Arequipa, Perú. *Quaternary Research* 56, 242-251.

Hooghiemstra, H., Stalling, H., Agwu, Ch.O.C., Dupont, L.M., 1992. Vegetational and climatic changes at the northern fringe of the Sahara 250,000–5000 years BP: evidence from 4 marine pollen records located between Portugal and the Canary Islands. *Review of Palaeobotany and Palynology* 74, 1-53.

Horwitz, L.K., Goldberg, P., 1989. A study of Pleistocene and Holocene hyaena coprolites. *Journal of Archaeological Science*, 16,71-94.

Hunt, C.O., Rushworth, G., 2005. Pollen taphonomy and airfall sedimentation in a tropical cave: the West Mouth of The Great Cave of Niah in Sarawak, Malaysian Borneo. *Journal of Archaeological Science* 32, 465-473.

James, H.F., Burney, D.A., 1997. The diet and ecology of Hawaii's extinct flightless waterfowl: evidence from coprolites. *Biological Journal of the Linnean Society* 62, 279-297.

Jiménez-Espejo, F., Martínez-Ruiz, F., Finlayson, C., Paytan, A., Sakamoto, T., Ortega,

- M., Finlayson, G., Iijima, K., Gallego, D., Fa, D., 2007. Climate forcing and Neanderthal extinction in southern Iberia: insights from a multiproxy marine record. *Quaternary Science Reviews* 26, 836-852.
- Jiménez-Espejo, F., Rodríguez-Vidal, J., Finlayson, C., Martínez-Ruiz, F., Carrión, J.S., García-Alix, A., Paytan, A., Giles-Pacheco, F., Fa, D.A., Finlayson, G., Cortés-Sánchez, M., Rodrigo Gámiz, M., González-Donoso, J.M., Linares, M.D., Cáceres, L.M., Fernández, S., Iijima, K., Martínez Aguirre, A., 2013. Environmental conditions and geomorphologic changes during the Middle – Upper Paleolithic in the southern Iberian Peninsula. *Geomorphology* 180, 205-216.
- Krause, J., Fu, Q., Good, J.M., Viola, B., Shunkov, M.V., Derevianko, A.P., Pääbo, S., 2010. The complete mitochondrial DNA genome of an unknown hominin from southern Siberia. *Nature* 464, 894-897.
- Kikvidze, Z., Ohsawa, M., 2001. Richness of Colchic vegetation: comparison between refugia of south-western and East Asia. *BMC Ecology* 1, 6.
- Kruuk, H., 1972. The spotted hyaena, a study of predation and social behaviour. The University of Chicago Press, Chicago.
- Kolodny, O., Feldman, M.W., 2017. A parsimonious neutral model suggests Neanderthal replacement was determined by migration and random species drift. *Nature, Communications* 8: 1040. DOI: 10.1038/s41467-017-01043-z.

Latorre, C., Betancourt, J.L., Rylander, K.A., Quade, J., 2002. Vegetation invasions into absolute desert: a 45,000 year rodent midden record from the Calama-Salar de Atacama basins, northern Chile (lat 22°/24°S). *Bulletin of the Geological Society of America* 114, 349-366.

Lebreton, V., Renault-Miskovsky, J., Carrión, J.S., Dupré, M., 2006. Etude palynologique du remplissage de la grotte du Boquete de Zafarraya. In: Barroso, C., de Limley, H. (Eds.), *La Grotte Boquete de Zafarraya*, Monographie Institut de Pléontologie Humaine, Junta de Andalucía. Consejería de Cultura, Málaga, pp. 629-660.

López-García, P., 1981. Análisis polínico del yacimiento de Los Azules (Cangas de Onís, Oviedo). *Botanica Macaronesica* 8, 243-248.

López-Merino, L., 2009. Paleoambiente y antropización en Asturias durante el Holoceno. Ph.D. Thesis. Universidad Autónoma de Madrid, Madrid.

López-Merino, L., Silva Sánchez, N., Kaal, J., López-Sáez, J.A. y Martínez Cortizas, A., 2012. Post-disturbance vegetation dynamics during the Late Pleistocene and the Holocene: An example from NW Iberia. *Global and Planetary Change* 92-93, 58-70.

- López-Sáez, J.A., López-García, P., 1999. Rasgos paleoambientales de la transición Tardiglaciario-Holoceno (16-7.5 BP) en el Mediterráneo ibérico, de Levante a Andalucía. In: Ferrer, C., Blázquez, A.M. (Eds.), *Geoarqueología i Quaternary litoral. Memorial M.P. Fumanal*, pp. 139-152.
- López-Sáez, J.A., López-García, P., Cortés, M., 2007. Paleovegetación del Cuaternario reciente: estudio arqueopalinológico. Cueva Bajoncillo (Torremolinos). Secuencia cronocultural y paleoambiental del Cuaternario reciente en la Bahía de Málaga. Centro de Ediciones de la Diputación Provincial de Málaga, pp. 139-156.
- Macphail, R.I., Goldberg, P., 2000. Geoarchaeological investigation of sediments from Gorham's and Vanguard Caves, Gibraltar: microstratigraphical (soil micromorphological and chemical) signatures. In: Stringer, C.B., Barton, R.N.E., Finlayson, J.C. (Eds.), *Neanderthals on the Edge*. Oxbow Books, Oxford, pp. 183-200.
- Macphail, R.I., Goldberg, P., Barton, R.N.E., 2013. Vanguard Cave sediments and soil micromorphology. In: Barton, R.N.E., Stringer, C.B., Finlayson, J.C. (Eds.), *Neanderthals in Context. A Report of the 1995-1998 Excavations at Gorham's and Vanguard Caves, Gibraltar*. Oxford University School of Archaeology, Oxford, pp. 193-210.
- Maher, L.J., 2006. Environmental information from guano palynology of insectivorous

bats of the central part of the United States of America. *Palaeogeography, Palaeoclimatology, Palaeoecology* 237, 19-31.

Maldonado, J., 1994. Evolución Tardiglacial y Holocena de los macizos del Noreste Peninsular. Ph.D. Thesis, Escuela Técnica Superior de Ingenieros de Montes, Universidad politécnica de Madrid, 171 pp.

Manzano, S., Carrión, J.S., López-Merino, L., Ochando, J., Munuera, M., Fernández, S. y González-Sampériz, P., 2018. Early to Mid-Holocene spatiotemporal vegetation change and tsunami impact in a paradigmatic coastal transitional system (Doñana National Park, Southwestern Europe). *Global and Planetary Change* 161, 66-81.

Marais, E., Scott, L., Gil-Romera, G., Carrión, J., 2015. The potential of palynology in fossil bat-dung from Arnhem Cave, Namibia. *Transactions of the Royal Society of South Africa* 70, 1-7.

McGee, D.M., deMenocal, P.B., 2017. The African Humid Period recorded in multi-proxy data: Climatic signatures and cultural consequences. *Oxford Research Encyclopedia of Climate Science*.

Mendoza-Fernández, A.J., Martínez-Hernández, F., Pérez-García, F.J., Garrido-Becerra, J.A., Benito, B., Salmerón, E., Guirado, J., Merlo, M.E., Mota, J.F., 2015. Extreme habitat loss in a Mediterranean habitat: *Maytenus senegalensis* subsp. *europaea*. *Plant Biosystems* 149,

<http://dx.doi.org/10.1080/11263504.2014.995146>

- Messenger, E., Lebreton, V., Marquer, L., Russo-Ermolli, E., Orain, R., Renault Miskovsky, J., Lordkipanidze, D., Despriée, J., Peretto, C., Arzarello, M., 2011. Palaeoenvironments of early hominins in temperate and Mediterranean Eurasia: new palaeobotanical data from Palaeolithic key-sites and synchronous natural sequences. *Quaternary Science Reviews* 30, 1439-1447.
- Mills, M.G.L., 1989. The Comparative Behavioral Ecology of Hyenas: The Importance of Diet and Food Dispersion. In: Gittleman, J.L. (Ed.), *Carnivore Behavior, Ecology, and Evolution*, Chapman and Hall, London, pp. 125-142.
- Moreno, A., López-Merino, L., Leira, M., Marco Barba, J., González-Sampériz, P., Valero- Garcés, B.L., López-Sáez, J.A., Santos, L., Mata, P., Ito, E., 2011. Revealing Holocene environmental history from the multiproxy record of a mountain lake (Lago Enol, N Iberian Peninsula). *Journal of Paleolimnology* 46, 327-349.
- Mota, J., Peñas, J., Castro, H., Cabello, J., Guirado, J.S., 1996. Agricultural development vs. biodiversity conservation: the Mediterranean semiarid vegetation in El Ejido (Almería, southeastern Spain). *Biodiversity and Conservation* 5, 1597-617.
- Muñoz-Sobrino, C., Ramil-Rego, P., Gómez-Orellana, L., 2004. Vegetation of the Lago Sanabria area (NW Iberia) since the end of the Pleistocene: a

palaeoecological reconstruction on the basis of two new pollen sequences. *Vegetation History and Archaeobotany* 13, 1-22.

Muñoz-Sobrino, C., Ramil-Rego, P., Rodríguez Guitián, M.A., 1997. Upland vegetation in the North-West Iberian Peninsula after the last glaciation: forest history and deforestation dynamics. *Vegetation History and Archaeobotany* 6, 215-233.

Muñoz-Sobrino, C., Ramil-Rego, P., Rodríguez Guitián, M.A., 2001. Vegetation in the mountains of northwest Iberian during the last glacial–interglacial transition. *Vegetation History and Archaeobotany* 10, 7-21.

Munuera, M., Carrión, J.S., 1991. Palinología de un depósito arqueológico en el sureste ibérico semiárido: Cueva del Algarrobo (Mazarrón, Murcia). *Cuaternario y Geomorfología* 5, 107-118.

Naughton, F., Sánchez-Goñi, M.F., Desprat, S., Turon, J.L., Duprat, J., Malaizé, B., Joli, C., Cortijo, E., Drago, T., Freitas, M.C., 2007. Present day and past (last 25000 years) marine pollen signal off western Iberia. *Marine Micropaleontology* 62, 91-114.

Navarro, C., Carrión, J.S., Navarro, J., Munuera, M., Prieto, A.R., 2000. An experimental approach to the palynology of cave deposits. *Journal of Quaternary Science* 15, 603-619.

- Navarro, C., Carrión, J.S., Munuera, M., Prieto, A.R., 2001. Cave surface pollen and the palynological potential of karstic cave sediments in palaeoecology. Review of Palaeobotany and Palynology 117, 245-265.
- Ortiz, J.E., Delgado, A., Julià, R., Lucini, M., Llamas, F.J., Reyes, E., Valle, M., 2004. The palaeoenvironmental and palaeohydrological evolution of Padul Peat Bog (Granada, Spain) over one million years. Organic Geochemistry 35, 1243-1260.
- Pantaleón-Cano, J., Yll, E.I., Pérez-Obiols, R., Roure, J.M., 2003. Palynological evidence for vegetational history in semi-arid areas of the western Mediterranean (Almeria, Spain). The Holocene 13, 109-119.
- Peñalba, M.C., 1994. The history of the Holocene vegetation in northern Spain from pollen analysis. Journal of Ecology 82, 815-832.
- Peñalba, M.C., Maurice, A., Guiot, J., Duplessy, J.C., de Beaulieu, J.L., 1997. Termination of the last glaciation in the Iberian Peninsula Inferred from the Pollen Sequence of Quintanar de la Sierra. Quaternary Research 48, 205-214.
- Perez, C., Bensusan, K., 2005. "A Guide to The Upper Rock Nature Reserve" (PDF). The Gibraltar Ornithological and Natural History Society. Retrieved 12 October 2012.

Pérez-Obiol, R., Julià, R., 1994. Climatic change on the Iberian peninsula recorded in a 30, 000 yr pollen record from lake Banyoles. *Quaternary Research* 41, 91-98.

Pettitt, P.B., Bailey, R.M., 2000. AMS radiocarbon and luminescence dating of Gorham's and Vanguard caves, Gibraltar, and implications for the Middle to upper palaeolithic transition in Iberia. In: Stringer, C.B., Barton, R.N.E., Finlayson, J.C. (Eds.), *Neanderthals on the Edge*. Oxbow Books, Oxford, pp. 155-162.

Planchais, N., 1962. Le pollen de quelques chênes de domaine méditerranéen occidental. *Pollen Spores* 4, 87-93.

Pons, A., Reille, M., 1988. The Holocene and Late Pleistocene pollen record from Padul (Granada, Spain): a new study. *Palaeogeography, Palaeoclimatology, Palaeoecology* 66, 243-263.

Postigo-Mijarra, J.M., Gómez Manzaneque, F., Morla, C. y Zazo, C., 2010. Palaeoecological significance of Late Pleistocene pine macrofossils in the Lower Guadalquivir Basin (Doñana natural park, southwestern Spain). *Palaeogeography, Palaeoclimatology, Palaeoecology* 295, 332-343.

Ramil-Rego, P., Gómez-Orellana, L., 1996. Dinámica climática y biogeográfica del área litoral–sublitoral de Galicia durante el Pleistoceno Superior-Holoceno. In: Ramil-Rego, P., Fernández-

Rodríguez, C., Rodríguez Guitián, M.A. (Eds.), *Biogeografía Pleistocena–Holocena de la Península Ibérica*. Xunta de Galicia. Santiago de Compostela, pp. 43-72.

Ramil-Rego, P., Taboada Castro, M.T., Aira Rodríguez, M.J., 1993. Estudio palinológico y factores de formación de la turbera de Gañidoira (Lugo, España). In: Fumanal, M.P., Bernabeu, J. (Eds.), *Estudios sobre Cuaternario, medios sedimentarios, cambios ambientales, hábitat humano*. Universitat de València, València, pp. 191-197.

Rhodes, E.J., 2012. OSL age estimates from Vanguard Cave. In: Barton, R.N.E., Stringer, C., Finlayson, C. (Eds.), *Neanderthals in Context: A Report of the 1995-1998 Excavations at Gorham's and Vanguard Caves, Gibraltar*. Oxford, Oxford University School of Archaeology. Institute of Archaeology, University of Oxford. Monograph 75, 211-217.

Ritchie, J.C., 1995. Tansley Review no. 83. Current trends in studies of long-term plant community dynamics. *The New Phytologist* 130, 469-494.

Rodríguez-Ariza, M.O., 2005. Análisis antracológico del yacimiento Solutrense de Cueva Ambrosio (Vélez, Almería). In: Sanchidrián, J.L., Márquez, A.M., Fullola, J.M. (Eds.), *La Cuenca Mediterránea durante el Paleolítico Superior 38000–10000 años*. IV Simposio de Prehistoria Cueva de Nerja. Málaga, pp. 226-233.

- Rodríguez-Vidal, J., Finlayson, G., Finlayson, C., Negro, J.J., Cáceres, L.M., Fa, D.A., Carrión, J.S., 2013. Undrowning a lost world - The Marine Isotope Stage 3 landscape of Gibraltar. *Geomorphology* 203, 105-114.
- Rodríguez-Vidal, J., d'Errico, F., Giles Pacheco, F., Blasco, R., Rosell, J., Jennings, R.P., Queffelec, A., Finlayson, G., Fa, D.A., Gutiérrez López, J.M., Carrión, J.S., Negro, J.J., Finlayson, S., Cáceres, L.M., Bernal, M.A., Fernández Jiménez, S., Finlayson, C., 2014. A rock engraving made by Neanderthals in Gibraltar. *Proceedings of the National Academy of Sciences* 111, 13301-13306.
- Ros Mora, M.T., 1987. Anàlisi antracològica de la cova de l'Arbreda. *Cypsela* 6, 67-71.
- Roucoux, K.H., Shackleton, N.J., de Abreu, L., 2001. Combined marine proxy and pollen analyses reveal rapid Iberian vegetation response to North Atlantic millennial-scale climate oscillations. *Quaternary Research* 56, 128-132.
- Roucoux, K.H., de Abreu, L., Shackleton, N.J., Tzedakis, P.C., 2005. The response of NW Iberian vegetation to North Atlantic climate oscillations during the last 65 kyr. *Quaternary Science Reviews* 24, 1637-1653.
- Ruiz-Zapata, M.B., Pérez-González, A., Dorado Valiño, M., Valdeolmillos

- Rodríguez, A., Bustamante Gutiérrez, I., Gil-García, M.J., 2000. Caracterización climática de las etapas áridas del Pleistoceno Superior en la Región Central Peninsular. *Geotemas* 1, 273-278.
- Ruiz-Zapata, M.B., Gil-García, M.J., Ruiz-Zapata, M.B., Gil-García, M.J., 2005. Los neandertalescantábricos: su paisaje vegetal. In: Montes Barquin, R., Lasheras Corrucho, J.A. (Eds.), *Neandertales cantábricos: estado de la cuestión*. Monografía, 20. Museo Nacional y centro de Investigación de Altamira, pp. 275-284.
- Sánchez-Goñi, M.F., 1993. De la taphonomie pollinique à la reconstitution de l'environnement. L'exemple de la région cantabrique. *BAR International Series* 586, Oxford. 207 pp.
- Sánchez-Goñi, M.F., Eynaud, F., Turon, J.L., Shackleton, N.J., 1999. High resolution palynological record of the Iberian margin: direct land-sea correlation for the Last Interglacial complex. *Earth and Planetary Science Letters* 171, 123-137.
- Sánchez-Goñi, M.F., Cacho, I., Turon, J.L., Guiot, J., Sierro, F.J., Peyrouquet, J.P., Grimalt, J.O., Shackleton, N.J., 2002. Synchronicity between marine and terrestrial responses to millennial scale climatic variability during the last glacial period in the Mediterranean region. *Climate Dynamics* 19, 95-105.
- Sánchez-Goñi, M.F., Loutre, M.F., Crucifix, M., Peyron, O., Santos, L., Duprat, J.,

- Malaizé, B., Turon, J.-L., Peyrouquet, J.-P., 2005. Increasing vegetation and climate gradient in Western Europe over the Last Glacial Inception (122-110 ka): data-model comparison. *Earth and Planetary Science Letters* 231, 111-130.
- Sánchez-Goñi, M.F., Landais, A., Fletcher, W.J., Naughton, F., Desprat, S., Duprat, J., 2008. Contrasting impacts of Dansgaard–Oeschger events over a western European latitudinal transect modulated by orbital parameters. *Quaternary Science Reviews* 27, 1136-1151.
- Sánchez-Marco, A., 2004. Avian zoogeographical patterns during the Quaternary in the Mediterranean region and paleoclimatic interpretation. *Ardeola* 51, 91-132.
- Schneider, H., Höfer, D., Trog, C., Mäusbacher, R., 2016. Holocene landscape development along the Portuguese Algarve coast - A high resolution palynological approach. *Quaternary International* 407, 47-63.
- Schulte, L., Julià, R., Burjachs, F., Hilgers, A., 2008. Middle Pleistocene to Holocene geochronology of the River Aguas terrace sequence (Iberian Peninsula): fluvial response to Mediterranean environmental change. *Geomorphology* 98, 13-33.
- Scott, L., 1987. Pollen analysis of hyena coprolites and sediments from Equus cave, Taung, southern Kalahari (South Africa). *Quaternary Research* 28, 144-156.

- Scott, L., 1994. Palynology of Late Pleistocene hyrax middens, southwestern Cape Province, South Africa: a preliminary report. *Historical Biology* 9, 71-81.
- Scott, L., Brink, J.S., 1992a. Quaternary palaeoenvironments of pans in central South Africa: palynological and palentological evidence. *South African Geograafer* 19, 22-34.
- Scott, L., Cooremans, B., 1992b. Pollen in recent *Procavia* (hyrax), *Petromus* (dassie rat) and bird dung in South Africa. *Journal of Biogeography* 19, 205-215.
- Scott, L., Vogel, J., 1992c. Short-term changes of climate and vegetation revealed by pollen analysis of hyrax dung in South Africa. *Review of Palaeobotany and Palynology* 74, 283-291.
- Scott, L., Fernández Jalvo, Y., Carrión, J.S., Brink, J., 2003. Preservation and interpretation of pollen in hyaena coprolites: taphonomic observations from Spain and southern Africa. *Palaeontologia Africana* 39, 83-91.
- Scott, L., Fernández Jalvo, Y., Carrión, J.S., Brink, J., 2004. Preservation and interpretation of pollen in hyaena coprolites: taphonomic observations from Spain and southern Africa. *Palaeontologia Africana* 39, 83-91.
- Siddall, M., Rohling, E.J., Almogi-Labin, A., Hemleben, C., Meischner, D., Schmelzer, I., Smeed, D.A., 2003. Sea-level fluctuations during the last glacial cycle. *Nature* 423, 853-858.

- Skinner, J.D., van Aarde, R.J., 1980. The distribution and ecology of the brown hyaena *Hyaena brunnea* and spotted hyaena *Crocuta Crocuta* in the central Namib Desert. *Madoqua* 12, 231-239.
- Slon, V., Mafessoni, F., Vernot, B., de Filippo, C., Grote, S., Viola, B., Hajdinjak, M., Peyrégne, S., Nagel, S., Brown, S., Douka, K., Higham, T., Kozlikin, M.B., Shunkov, M.V., Derevianko, A.P., Kelso, J., Meyer, M., Prüfer, K., Pääbo, S. 2018. The genome of the offspring of a Neanderthal mother and a Denisovan father. *Nature*, doi: 10.1038/s41586-018-0455-x.
- Spikins, P., Needham, A., Tilley, L., Hitchens, G., 2018. Calculated or caring? Neanderthal healthcare in social context, *World Archaeology*, DOI: 10.1080/00438243.2018.1433060.
- Stringer, C.B., Barnes, I., 2015. Deciphering the Denisovans. *Proceedings of the National Academy of Sciences* 112, 15542-15543.
- Stevenson, A.C., 1984. Studies in the vegetational history of S.W. Spain. III. Palynological investigations at El Asperillo, Huelva. *Journal of Biogeography* 11, 527-551.
- Stewart, J.R., 2005. The ecology and adaptation of Neanderthals during the non-analogue environment of Oxygen Isotope Stage 3: Armageddon or entente? The demise of the European Neanderthals in Isotope Stage 3. *Quaternary International* 137, 35-46.

- Stringer, C., Finlayson, C., Barton, R.N.E., Fernández-Jalvo, Y., Cáceres, I., Sabin, R.C., Rhodes, E.J., Curren, A.P., Rodríguez-Vidal, J., Giles-Pacheco, F., Riquelme-Cantal, J.A., 2008. Neanderthal exploitation of marine mammals in Gibraltar. *Proceedings of the National Academy of Sciences* 105, 14319-14324.
- Uzquiano, P., 1988. Analyse anthracologique du Tossal de la Roca (Paléolithique Supérieur-final/Epipaléolithique, province d'Alicante, Espagne). *Revue PACT*, 22.
- Uzquiano, P., 1992a. L'homme et le bois au Paléolithique en Région Cantabrique, Espagne. In: Vernet, J.L. (Ed.), *Les exemples d'Altamira et El Buxu. Les charbons de bois, les anciens écosystèmes et le rôle de l'homme*. *Bulletin de la Société Botanique de France. Actualités Botaniques*, 2/3/4. Paris, pp. 361-372.
- Uzquiano, P., 1992b. The Lateglacial–Postglacial transition in the Cantabrian Cordillera (Asturias and Cantabria, Spain) based on charcoal analysis. *Palaios* 7, 540-547.
- Uzquiano, P., 1995. La disparition de *Picea* à la fin du Pléistocène supérieur en Région Cantabrique d'après l'anthracanalyse : déterminisme climatique et anthropique. *Comptes Rendus à l'Académie des Sciences*, Paris, t. 321, série IIa, pp. 545-551.

- Uzquiano, P., 1998. La végétation cantabrique de 13000 à 9000 BP d'après l'analyse anthracologique. Habitats et ramassages de bois dans un milieu changeant. Proceedings of the XIIIth UISPP Congress, vol. I (A.B.A.C.O. (Ed.). Forli, Italia, pp. 477-482.
- Uzquiano, P., 2005. El Registro Antracológico durante la transición Musteriense-Paleolítico Superior Inicial en la Región Cantábrica: vegetación, paleoambiente y modos de vida en torno al fuego. In: Montes, R., Lasheras, J.A. (Eds.), Neandertales cantábricos, estado de la cuestión. Monografías, 20. Museo de Altamira, Santander, pp. 255-274.
- Uzquiano, P., 2007. La Antracología de las unidades musterienses y del Auriñaciense de Transición de la cueva de El Castillo (1984-2001). In: Maillo, J.M., Baquedano, E. (Eds.), Dinámica de la vegetación y de gestión del combustible. : Miscelánea en homenaje a Victoria Cabrera, vol. 1. Museo Arqueológico Regional, Alcalá de Henares, Zona Arqueológica, pp. 132-143.
- Uzquiano, P., 2008. Domestic fires and vegetation cover among Neanderthals and Anatomic Modern Human groups (N 53-30 kyrs. BP) in the Cantabrian region (Cantabria, Northern Spain). In: Fiorentino, G., Magri, D. (Eds.), Charcoal from the Past: Cultural and Palaeoenvironmental Implications. Proceedings of the IIIrd International Meeting of Anthracology. Cavallino-Lecce (Italy). 28th June–1st July 2004: British Archaeological Reports, 1807, pp. 273-285.

- Uzquiano, P., 2016. Vegetation landscape, firewood management and domestic fires in the caves of Cualventi, El Linar and Las Aguas (Alfoz de Lloredo, Cantabria, Spain). *Monografías del Museo Nacional y Centro de Investigación de Altamira* 26, 172–195.
- Uzquiano, P., Arbizu, M., Arsuaga, J.L., Adan, G., Aranburu, A., Iriarte, E., 2008. Datos paleoflorísticos en la cuenca media del Nalón entre 40-32 ka. BP: antracoanálisis de la cueva del Conde (Santo Adriano, Asturias). In: Baena, J., Lario, J. (Eds.), *Actas XII Reunión Nacional de Cuaternario AEQUA*, Ávila: Cuaternario y Geomorfología, 22, pp. 121-133.
- Valdeolmillos, A., Dorado Valiño, M., Ruiz-Zapata, M.B., Bardají, T., Bustamante, I., 2003. Paleoclimatic record of the Last Glacial Cycle at Las Tablas de Daimiel National Park (Southern Iberian Meseta, Spain). In: Ruiz-Zapata, M.B., Dorado Valiño, M., Valdeolmillos, A., Gil-García, M.J., Bardají, T., de Bustamante, I., Martínez Mendizábal, I. (Eds.), *Quaternary Climatic Changes and Environmental Crises in the Mediterranean Region*. Alcalá de Henares, pp. 222-228.
- Valero-Garcés, B.L., Delgado-Huertas, A., Navas, A., Machin, J., González-Sampériz, P., Kelts, K., 2000a. Quaternary palaeohydrological evolution of a playa lake: Salada Mediana, central Ebro Basin, Spain. *Sedimentology* 47, 1135-1156.

- Valero-Garcés, B.L., González-Sampériz, P., Delgado-Huertas, A., Navas, A., Machin, J., Kelts, K., 2000b. Late glacial and Late Holocene environmental and vegetational change in Salada Mediana, central Ebro Basin, Spain. *Quaternary International* 73-74, 29-46.
- Valero-Garcés, B.L., González-Sampériz, P., Navas, A., Machin, J., Delgado-Huertas, A., Peña-Monne, J.L., Sancho-Marcen, C., Stevenson, T., Davis, B., 2004. Paleohydrological fluctuations and steppe vegetation during the last glacial maximum in the central Ebro valley (NE Spain). *Quaternary International* 122, 43-55.
- van der Knaap, W.O., Van Leeuwen, J.F.N., 1997. Late Glacial and early Holocene vegetation succession, altitudinal vegetation zonation, and climatic change in the Serra da Estrela, Portugal. *Review of Palaeobotany and Palynology* 97, 239-285.
- van Geel, B., Coope, G.R., Van der Hammen, T., 1989. Palaeoecology and stratigraphy of the Lateglacial type section at Usselo (The Netherlands). *Review of Palaeobotany and Palynology* 60, 25-129.
- Varki, A., 2016. Why are there no persisting hybrids of humans with Denisovans, Neanderthals, or anyone else?. *Proceedings of the National Academy of Sciences* 113, 2354-2354.
- Vegas, J., Pérez-González, A., Ruiz-Zapata, M.B., López, M.J., Pollard, J.P., López-Sáez, J.A., Dorado, M., Gil-García, M.J., Valdeolmillos, A.,

- McIntosh, G., Osete, M.L., Uzquiano, P., Delgado, A., 2001. Environmental events occurred during the Holocene in Laguna Grande and Laguna del Hornillo lacustrine records. Northwestern of the Iberian Range (Spain). In: Nostra, Terra (Ed.), Intercomparison among the Mediterranean Holocene Lacustrine Sequences: Temporal and Spatial Extension of Environmental Short Events. Schriften der Alfred-Wegener-Stiftung 2001/2. Institute of Earth Science (Jaume Almera). CSIC, Girona, pp. 57-60.
- Vegas, J., Ruiz-Zapata, M.B., Ortiz, J.E., Galán, J., Torres, T., García-Cortés, A., Pérez- González, A., Gallardo-Millán, J.L., 2008. Identificación de las principales fases áridas del Pleistoceno superior en el registro sedimentario lacustre del mar de Fuentillejo (Campo de Calatrava). Geotemas 10, 1467-1470.
- Vegas-Vilarrúbia, T., Sigro, J., Giralt, S., 2012. Connection between El Niño-Southern Oscillation events and river nitrate concentrations in a Mediterranean river. Science of the Total Environment 426, 446-453.
- Velázquez, N.J., Burry, L.S., 2012. Palynological analysis of Lama guanicoe modern feces and its importance for the study of coprolites from Patagonia, Argentina. Review of Palaeobotany and Palynology 184, 14-23.
- Vernet, J.L., 1997. L'homme et la forêt méditerranéenne de la Préhistoire à nos jours. Paris, ed. Errance, 247 pp.

- Vernet, J.L., Terral, J.F., 2006. Les charbons de bois des niveaux mousteriens et protoaurignaciens de la Grotte du Boquete de Zafarraya. In: Barroso, C., de Lumley, H. (Eds.), *La Grotte du Boquete de Zafarraya- tome-II*. Junta de Andalucía, Consejería de Cultura, pp. 661-673.
- Villa, P., Sánchez-Goñi, M.F., Cuenca, G., Grün, R., Ajas, A., García Pimienta, J.C., Lees, W., 2010. The archaeology and palaeoenvironment of an Upper Pleistocene hyena den: an integrated approach. *Journal of Archaeological Science* 37, 919-935.
- Walker, M. J., 2001. Excavations at Cueva Negra del Estrecho del Río Quípar and Sima de las Palomas del Cabezo Gordo: two sites in Murcia (south-east Spain) with Neanderthal skeletal remains, Mousterian palaeolithic assemblages and late Middle to early Upper Pleistocene fauna. In: *A very remote period indeed. Papers on the palaeolithic presented to Derek Roe*, (ed. by S. Milliken, J. Cook, pp. 153-159, Oxbow Books, Oxford.
- Ward, I., Larcombe, P., Mulvaney, K., Fandry, C., 2013. The potential for discovery of new submerged archaeological sites near the Dampier Archipelago, Western Australia. *Quaternary International* 308-309, 216-229.
- Welker, F., Hajdinjak, M., Talamo, S., Jaouen, K., Dannemann, M., David, F., Julien, M., Meyer, M., Kelso, J., Barnes, I., Brace, S., Kamminga, P., Fischer, R., Kessler, B.M., Stewart, J.R., Pääbo, S., Collins, M.J., Hublin, J.J., 2016.

Palaeoproteomic evidence identifies archaic hominins associated with the Châtelperronian at the Grotte du Renne. *Proceedings of the National Academy of Sciences* 113, 11162-11167.

Williams, J., Grimm, E.C., Blois, J.L., Charles, D.F., Davis, E.B., Goring, S.J., Graham, R.W., Smith, A.J., Anderson M., Arroyo-Cabrales, J., Ashworth, A.C., Betancourt, J.L., Bills, B.W., Booth, R.K., Buckland, P.I., Curry, B.B., Giesecke, T., Jackson, S.T., Latorre, C., Nichols, J., Purdum, T., Roth, R.E., Stryker, M., Takahara, H., 2018. The Neotoma paleoecology database, a multiproxy, international, community-curated data resource. *Quaternary Research* 89, 156-177.

Wolf, D., Kolb, T., Alcaraz-Castaño, M., Heinrich, S., Baumgart, P., Calvo, R., Sánchez, J., Ryborz, K., Schäfer, I., Bliedtner, M., Zech, R., Zöller, L., Faust, D., 2018. Climate deteriorations and Neanderthal demise in interior Iberia. *Scientific Reports* 8, article number 7048. Doi: 10.1038/s41598-018-25343-6.

Wood, R.E., Barroso-Ruiz, C., Caparrós, M., Jordá Pardo, J.F., Galván Santos, B., Higham, T.F.G., 2013. Radiocarbon dating casts doubt on the late chronology of the Middle to Upper Palaeolithic transition in southern Iberia. *Proceedings of the National Academy of Sciences* 110, 2781-2786.

Yll, E.I., Carrión, J.S., Pantaleón, J., Dupré, M., La Roca, N., Roure, J.M., Pérez-Obiols, R., 2003. Palinología del Cuaternario reciente en la Laguna de Villena (Alicante). *Anales de Biología* 25, 65-72.

- Yll, R., Carrión, J.S., Marra, A.C., Bonfiglio, L., 2006. Pollen in late Pleistocene hyena coprolites from San Teodoro Cave (Sicily, Italy). *Palaeogeography, Palaeoclimatology, Palaeoecology* 237, 32-39.
- Zilhão, J., Marks, A.E., Ferring, C.R., Bicho, N.F., Figueiral, I., 1995. The Upper Paleolithic of the Rio Maior Basin (Portugal). Preliminary results of a 1987-1993 portuguese–american research project. *Trabalhos de Antropologia e Etnologia* 35, 69-82.
- Zilhão, J., Davis, S., Duarte, C., Soares, A.M., Steier, P., Wild, E., 2010. Pego do Diabo (Loures, Portugal): dating the emergence of anatomical modernity in westernmost Eurasia. *PLOS ONE* 5, e8880.
- Zilhão, J., Ajas, A., Badal, E., Burow, C., Kehl, M., López-Sáez, J.A., Pimenta, C., Preece, R.C., Sanchis, A., Sanz, M., Weniger, G.C., White, D., Wood, R., Angelucci, D.E., Villaverde, V., Zapata, J., 2016. Cueva Antón: A multi-proxy MIS 3 to MIS 5a paleoenvironmental record for SE Iberia. *Quaternary Science Reviews* 146, 251-273.
- Zilhão, J., Anesin, D., Aubry, T., Badal, E., Cabanes, D., Kehl, M., Klasen, N., Lucena, A., Martín-Lerma, I., Martínez, S., Matias, H., Susini, D., Steier, P., Wild, E.M., Angelucci, D.E., Villaverde, V., Zapata, J., 2017. Precise dating of the Middle-to-Upper Paleolithic transition in Murcia (Spain) supports late Neandertal persistence in Iberia. *Heliyon* 3 (2017) e00435.

doi:10.1016/j.heliyon.2017. e00435.

ACCEPTED MANUSCRIPT

Figure 1. Location of Vanguard and Gorham's Caves, Gibraltar, southern Iberia, and reconstruction of the Gibraltar Peninsula during the LGM when sea level was c. 100 m below the present-day position (Rodríguez-Vidal et al., 2014; Finlayson and Carrión, 2006)

Figure 2. Plan view map of the Vanguard Cave site. Redrawn from Doerschner et al. (2018)

Figure 3. Profiles sampled for pollen analysis in Vanguard Cave

Figure 4. Uppermost part of Vanguard Cave's current excavation (Levels 1-6)

Figure 5. Hyaena coprolites from Vanguard Cave. Chronology: c. 45-60 ka, according OSL data by Doerschner et al. (2018)

Figure 6. Pollen diagram of coprolites from Vanguard Cave (i)

Figure 7. Pollen diagram of coprolites from Vanguard Cave (ii)

Figure 8. Synthetic pollen diagram of coprolites from Gorham's and Vanguard Caves. Horizontal columns show average percentages per archaeological level. The chronology

of the levels including coprolites is c. 41-11 ka in Gorham's (Levels IV-III) and c. 60-45 ka in Vanguard Cave

Figure 9. Full glacial (MIS 4 to MIS 2) distribution of: i) Mesothermophilous taxa (deciduous *Quercus*, *Corylus*, *Alnus*, *Tilia*, and *Fagus*); ii) Mesothermophilous taxa including Sclerophyllous elements (evergreen *Quercus*, *Olea*, *Pistacia*, *Phillyrea*, *Myrtus*, *Buxus*, and *Rhamnus*); and iii) Mesothermophilous taxa including sclerophyllous elements and Ibero- Maghrebian scrub (*Maytenus*, *Periploca*, *Ziziphus*, *Withania*, *Lycium*, and *Calicotome*). The background shows the current bioclimatic belts of the Iberian Peninsula. Updated from González-Sampériz et al. (2010): see Table 2 for sites.

Table 1. Polleniferous coprolite samples from Vanguard Cave. Coordinates and palynological characteristics

Coprolite	Level	N°	Coordinates	Weight (g)	Concentration (grains/g)	Indeterminable (%)	Pollen sum	Number of taxa
VANc1	4	70	K61 x18 y17	7,1	12704	5,91	254	21
VANc2	5	13	L60C x18 y17	6,2	14055	2,69	372	21
VANc3	5	14	L60C x22 y17	6,2	6736	9,85	203	21
VANc4	5	69	K60D x76 y17	6,3	7223	4,43	271	28
VANc5	5	27	L59A x37 y60	7,1	9884	4,76	399	30
VANc6	5	25	L60A x10 y69	4,6	13478	4,28	397	20
VANc7	5	24	L60A x8 y70	6,4	1954	0,00	133	4
VANc8	5	26	L60A x5 y78	7,0	9722	7,34	177	19
VANc9	5	27	L60A x9 y78	7,0	89601	7,56	225	19

VANc1 0	5	2 8	L60A x12 y100	6,8	10179	3,17	221	24
VANc1 1	5	2 2	K60B x80 y82	7,3	7326	0,00	353	11
VANc1 2	5	2 3	L60B x81 y82	6,5	23392	5,00	60	13
VANc1 3	5	2 8	L59A x44 y88	7,0	10958	11,86	194	15
VANc1 4	5	1 0	K59A x1 y90	6,9	11993	3,02	331	21
VANc1 5	5	3 9	L60A x15 y96	7,0	12280	2,56	313	30
VANc1 6	6b	4 9	K59B x70 y56	3,5	17214	5,22	268	15
VANc1 7	6b	5 0	K59B x69 y90	4,9	27856	4,23	284	22

Table 2 . Geographic coordinates, fossil material, and chronostratigraphy of the sites mapped in Figure 9. Asteriks for sites added to the work by González Sampériz et al. (2010)

No.	Site	Coordinates	Material	Chronostratigraphy (only Pleistocene)	References
in Fig. 11					
Northern Iberia					
1	Altamira cave (Cantabria)	43°22'N 4°06'W 75 (m) asl	Charcoal	MIS 2	Uzquiano (1992a,b)
2	Area Longa (Lugo)	43°36'N 7°18'W 0 (m) asl	Pollen	MIS 5 to MIS 3	Gómez- Orellana et al. (2007)
3	Cobranche cave (Cantabria)	43°18'N 3°32'W 600 (m) asl	Pollen Charcoal	MIS 3–MIS 2	Ruiz-Zapata et al. (2005), Uzquiano (2005, 2008)
4	Covalejos cave (Cantabria)	43°24'N 3°56'W 80 (m) asl	Pollen Charcoal	MIS 3	Ruiz-Zapata et al. (2005), Uzquiano (2005, 2008)
5	Cualventi cave	43°23'N	Charcoal	MIS 2	Uzquiano

	(Cantabria)	4°08'W			unpublished
		75 (m) asl			data
6	El Castillo cave	43°17'N	Charcoal	MIS 4–MIS 3	Uzquiano
	(Cantabria)	3°58'W			(2005, 2007,
		170 (m) asl			2008)
7	El Conde cave	43°16' N	Charcoal	MIS 3	Uzquiano et al.
	(Asturias)	5°58'W			(2008)
		600 (m) asl			
8	El Esquilleu	43°12'N	Charcoal	MIS 3	Uzquiano
	cave	4°36'W			(2005, 2008)
	(Cantabria)	350 (m) asl			
9	El Linar cave	43°20'N	Charcoal	MIS 2	Uzquiano
	(Cantabria)	4°10'W			(2016)
		120 (m) asl			
11	La Pila cave	43°25'N	Charcoal	MIS 2	Uzquiano
	(Cantabria)	4°01'W			(1992a, 1995,
		25 (m) asl			1998)
12	Lago de Ajo	43°02' N	Pollen	MIS 2	Allen et al.
	(Asturias)	6°08'W			(1996)
		1570 (m)			
		asl			
13	Lago Enol	43°16'N	Pollen	MIS 2	Moreno et al.

	(Asturias)	4°59'W			(2011); López-
		1070 (m)			Merino (2009)
		asl			
14	Lagoa de	42°35'N	Pollen	MIS 3–MIS 2	Muñoz-Sobrino
	Lucenza	7°07'W			et al. (2001)
	(Lugo)	1375 (m)			
		asl			
15	Las Aguas cave	43°22'N	Charcoal	MIS 2	Uzquiano
	(Cantabria)	4°11'W			unpublished
		100 (m) asl			data
16	Las Caldas cave	43°19'N	Charcoal	MIS 2	Uzquiano
	(Asturias)	5°55'W			unpublished
		160 (m) asl			data
17	Lezetxiki cave	43°4'N	Pollen	Middle	Sánchez-Goñi
	(Guipuzcoa)	2°31'W		Pleistocene—MIS	(1993);
		350 (m) asl		3	Arrizabalaga et
					al. (2004)
18	Los Azules	43°21'N 5°	Charcoal	MIS 2	Uzquiano
	cave	06'W			(1992a,b);
	(Asturias)	600 (m) asl			López-García
					(1981)
19	Moucide	43°35'N	Pollen	MIS 3	Ramil-Rego and
	(Lugo)	7°19'W			Gómez-

		90 (m) asl			Orellana et al. (2001)
20	PRD-4*	42°32' N 8°31' W 260 (m) asl	Pollen	MIS 2	López-Merino et al. (2012)
21	Oia (Pontevedra)	41°59'N 8°52'W 5 (m) asl	Pollen	MIS 3–MIS 2	Gómez- Orellana (2002)
22	Pozo de Carballal (Lugo)	42° 42'N 7°06'W 1330 (m) asl	Pollen	MIS 2	Muñoz-Sobrino et al. (1997)
23	Sopeña rockshelter (Asturias)	43°19'N 4°58'W 450 (m) asl	Charcoal	MIS 3	Uzquiano, unpublished data
West–Northwestern Iberia					
24	Buraca Escura (Portuguese Extremadura)	39°54'N 8°35'W 350 (m) asl	Charcoal	MIS 2	Aubry et al. (2001)
25	Buraca Grande (Portuguese Extremadura)	39°55'N 8°36'W 350 (m) asl	Charcoal	MIS 2	Figueiral and Terral (2002)
26	Cabeço de	39°20'N	Charcoal	MIS 3–MIS 2	Figueiral

	Porto Marinho	8°56'W			(1993); Zilhão
	(Portuguese	70 (m) asl			et al. (1995a,b)
	Extremadura)				
27	Charca da	40°20'N	Pollen	MIS 2	van der Knaap
	Candiera	7°34'W			and van
	(Serra da	1409 (m)			Leeuwen (1997)
	Estrela	asl			
	Portugal)				
28	Gruta do	39°38'N	Charcoal	MIS 2	Figueiral,
	Caldeirao	8°24'W			unpublished
	(Portuguese	120 (m) asl			data
	Extremadura)				
29	Algarve*	37°6'N	Pollen	MIS 2	Schneider et
		8°21'W			al. (2016)
		0 (m) asl			
30	Guadiana	37°16'N	Pollen	MIS 2	Fletcher et al.
	Estuary	7°27'W			(2007)
	(Beliche	24 (m) asl			
	Portugal)				
31	El Asperillo*	04' 16" N,	Pollen	MIS 2	Stevenson
		20 88' W			(1984); Postigo-
		0-30 (m)			Mijarra (2010)
		asl			
32	Cancela de la	36°59'N	Pollen	MIS 2	Manzano et al.
	Aulaga*	6°25'W			(2018)

	(Huelva)	0 (m) asl			
33	La Roya	42°07'N 6°	Pollen	MIS 2	Allen et al.
	(Zamora)	42'W			(1996); Muñoz-
		1608 (m)			Sobrino et al.
		asl			(2004)
34	Lagoa de As	42°45'N	Pollen	MIS 2	Maldonado
	Lamas	6°53'W			(1994)
	(Orense)	1360 (m)			
		asl			
35	Lagoa de	41°49'N	Pollen	MIS 2	Ramil-Rego et
	Marinho	7°56'W			al. (1993)
	(Portugal)	1150 (m)			
		asl			
36	Laguna	42°08'N	Pollen	MIS 3–MIS 2	Muñoz-Sobrino
	Sanguijuela	6°42'W			et al. (2004)
	(Zamora)	1080 (m)			
		asl			
37	Lapa do	39°35'N	Charcoal	MIS 2	Figueiral,
	Anecrial	8°47'W			unpublished
	(Portuguese	350 (m) asl			data
	Extremadura)				
38	Lleguna	42°07'N	Pollen	MIS 2	Muñoz-Sobrino
	(Zamora)	6°43'W			et al. (2004)
		1050 (m)			
		asl			

Iberian Range and

Central Iberia

39	Arenales de San Gregorio (Ciudad Real)	39°18'N 3°02'W 640 (m) asl	Pollen	MIS 3–MIS 2	Ruiz-Zapata et al. (2000)
40	Buena Pinta cave (Madrid)	40°56'N 3°46'W 1100 (m) asl	Charcoal	MIS 4	Uzquiano, unpublished data
41	Camino (Madrid)	40°36'N 3°16'W 1100 (m) asl	Charcoal	MIS 4	Uzquiano, unpublished data
42	Fuentillejo (Ciudad Real)	38°56'N 4°03'W 635 (m) asl	Pollen	MIS 3–MIS 2	Vegas et al. (2008)
43	Hoyos de Iregua (La Rioja)	42°01'N 2°44'W 1780 (m) asl	Pollen	MIS 2	Gil-García et al. (2002)
44	Laguna del Hornillo (Soria)	41°58'N 2°50'W 1820 (m) asl	Pollen	MIS 2	Gómez-Lobo (1993)

45	Laguna Grande (Soria)	42°02'N 3°01'W 1510 (m) asl	Pollen	MIS 2	Vegas et al. (2001)
46	Mesa de Ocaña (Madrid)	39°55'N 3°29'W 700 (m) asl	Pollen	MIS 2	Ruiz-Zapata et al. (2000)
47	Quintanar de la Sierra (Burgos)	42°01'N 3°01'W 1470 (m) asl	Pollen	MIS 2	Peñalba (1994); Peñalba et al. (1997)
48	TD — Tablas de Daimiel (Ciudad Real)	39°09'N 3°42'W 600 (m) asl	Pollen	MIS 3–MIS 2	Valdeolmillos et al. (2003)
49	Torrejones (Guadalajara)	41°00'N 3°15'W 1100 (m) asl	Pollen	MIS 4	Carrión et al. (2007)
Pyrenees and northeastern Iberia					
50	Abric Romaní (Barcelona)	41°32'N 01°17'W 300 (m) asl	Pollen Charcoal	MIS 4–MIS 3	Burjachs and Julià (1994); Burjachs and Allué (2003)
51	Banyoles	42°07'N	Pollen	Early–Middle	Elhaï, (1966);

	(Girona)	02°45'E		Pleistocene —	Pérez-Obiol and
		173 (m) asl		MIS 2	Julà (1994)
52	Cova 120	42°16'N 2°	Charcoal	MIS 3	Agustí et al.
	(Girona)	36'E			(1987)
		460 (m) asl			
53	El Portalet	42°48' N	Pollen	MIS 3–MIS 2	González-
	(Huesca)	0°23' W			Sampériz et al.
		1980 (m)			(2006)
		asl			
54	Gabasa cave	42°00'N	Pollen	MIS 3	González-
	(Huesca)	4°06'E			Sampériz et al.
		780 (m) asl			(2003)
55	Estanya*	42°02'N,	Pollen	MIS 2	Vegas-
		0°32'E,			Vilarrubia et al.
		670 (m) asl			(2013);
					González-
					Sampériz et al.
					(2017)
56	L'Abreda cave	42°09'N	Pollen	MIS 3–MIS 2	Ros Mora
	(Girona)	02°44'W	Charcoal		(1987);
		200 (m) asl			Burjachs (1993)
57	Pla de l'Estany	42°11'N	Pollen	MIS 6 to MIS 2	Burjachs (1990)
	(Girona)	2°32'E			
		520 (m) asl			

58	Salada de Mediana (Zaragoza)	41°30'N 0°44'W 350 (m) asl	Pollen	MIS 2	Valero-Garcés et al. (2000a,b); González- Sampériz et al. (2008)
59	San Juan de Mozarrifar (Zaragoza)	41°44'N 2°51'W 220 (m) asl	Pollen	MIS 3	Valero-Garcés et al. (2004)
60	Tramacastilla palaeolake (Huesca)	42°43'N 0°23'W 1640 (m) asl	Pollen	MIS 2	González- Sampériz et al. (2005)
61	Villarquemado* (Teruel)	40°30'N; 1°18'W 1000 (m) asl	Pollen	MIS 2	Arambarri et al. (2014)
South-southeastern Iberia					
62	Cueva Antón	38° 3'N 1°29'W 350 (m) asl	Pollen	MIS 5-3	Zilhão et al. (2016)
63	Algarrobo cave (Murcia)	37°38'N 1°17'W 290 (m) asl	Pollen	MIS 2	Munuera and Carrión (1991)
64	Ambrosio cave	37°49'N	Charcoal	MIS 2	Rodríguez-

	(Almería)	2°5'W			Ariza (2005)
		950 (m) asl			
65	Bajondillo	36°38'N	Pollen	MIS 3–MIS 2	López-Sáez et
	(Málaga)	4°29'W			al. (2007)
		0 (m) asl			
66	Boquete de	36°56'N	Pollen	MIS 3	Lebreton et al.
	Zafarraya	4°07'W	Charcoal		(2006); Vernet
	(Málaga)	1022 (m)			and Terral
		asl			(2006)
67	Carihuela cave	37°26'N	Pollen	MIS 5 to MIS 2	Carrión
	(Granada)	3°25'W	Charcoal		(1992a);
		1020 (m)			Carrión et al.
		asl			(1998, 1999);
					Fernández et al.
					(2007)
68	Cova Beneito	38°48'N	Pollen	MIS 3–MIS 2	Carrión
	(Alicante)	0°28'W	Charcoal		(1992b);
		680 (m) asl			Carrión and
					Munuera
					(1997);
					Uzquiano,
					unpublished
					data
69	Cova Bolumini	38°50'N	Charcoal	MIS 2	Badal (1991)
	(Alicante)	0°00'W			

		170 (m) asl			
70	Cova de Les	38°41'N	Charcoal	MIS 3–MIS 2	Badal (1991);
	Cendres	0°09'E			Vernet (1997);
	(Alicante)	45 (m) asl			Badal and
					Carrión (2001)
71	Vanguard	36° 7'N	Pollen	MIS 3	In this paper
		5°20'W			
		0 (m) asl			
72	Gorham's cave	36°07'N	Pollen	MIS 3–MIS 2	Carrión et al.
	(Gibraltar)	5°20'W	Charcoal		(2008)
		5 (m) asl			
73	Hoyo de la	36°42'N	Charcoal	MIS 2	Uzquiano,
	Mina	4°19'W			unpublished
	cave (Málaga)	100 (m) asl			data
74	La Ratlla del	38°16'N	Charcoal	MIS 2	Badal (1991)
	Bubo (Alicante)	0°48'W 200			
		(m) asl			
75	Laguna de San	38°56'N	Pollen	MIS 3–MIS 2	Dupré et al.
	Benito	1°06'W			(1996)
	(Valencia)	671 (m) asl			
76	Laguna de	38°37'N	Pollen	MIS 4 to MIS 2	Yll et al. (2003)
	Villena	0°55'W			
	(Alicante)	502 (m) asl			
77	Las Ventanas	37°26'N	Pollen	MIS 2	Carrión et al.

	cave	3°26'W			(2001)
	(Granada)	1056 (m)			
		asl			
78	Malladetes cave	39°00'N	Pollen	MIS 3–MIS 2	Dupré (1988)
	(Valencia)	0°17'W			
		500 (m) asl			
79	Navarrés	39°06'N	Pollen	MIS 3– MIS 2	Carrión and
	(Valencia)	0°41'W		MIS 2	Dupré (1996);
		225 (m) asl			Carrión and
					Van Geel
					(1999)
80	Nerja cave	36°45'N	Charcoal	MIS 2	Badal (1991);
	(Málaga)	3°50'W			Vernet (1997);
		110 (m) asl			Aura et al.,
					(2002)
81	Padul	37°00'N	Pollen	MIS 11 to MIS 2	Florschütz et al.
	(Granada)	3°36'W			(1971); Pons
		723 (m) asl			and Reille
					(1988); Ortiz et
					al. (2004)
82	Perneras cave	37°32'N	Pollen	MIS 3–MIS 2	Carrión et al.
	(Murcia)	1°25'W			(1995)
		100 (m) asl			
83	Salines	38°30'N	Pollen	MIS 2	Giralt et al.
	(Alicante)	0°53'W			(1999)

		470 (m) asl			
84	Alfaix (Almería)	37° 8'N 1°56'W	Pollen	MIS5-3	Schulte et al. 2008
		90 (m) asl			
85	San Rafael (Almería)	36°46'N 2°37'W	Pollen	MIS 2	Pantaleón-Cano et al. (2003)
		8 (m) asl			
86	Santa Maira (Alicante)	38°43'N 0°13'W	Charcoal	MIS 2	Aura et al. (2005)
		650 (m) asl			
87	Siles lake (Jaén)	38°23'N 2°30'W	Pollen	MIS 2	Carrión (2002a)
		1320 (m) asl			
88	Sima de Las Palomas (Murcia)	37°47'N 0°53'W 120 (m) asl	Pollen	MIS 3–MIS 2	Carrión et al. (2003)
89	Tossal de La Roca (Alicante)	38°47'N 0°15'W 650 (m) asl	Pollen Charcoal	MIS 2	López-Sáez and López-García (1999); Uzquiano (1988)
90	Túnel dels Sumidors (Valencia)	38°53'N 0°41'W 500 (m) asl	Pollen	MIS 2	Dupré (1988)

Marine records

91	8057B (Portugal)	37°41'N 10°5'W	Pollen	MIS 2	Hooghiemstra et al. (1992)
		2811 water depth (m)			
92	MD03-2697 (Galicia)	42°09'N 9°42'W	Pollen	MIS 2	Naughton et al. (2007);
		2164 water depth (m)			Sánchez-Goñi et al. (2008)
93	MD95-2039 (Portugal)	40°34'N 10°20'W	Pollen	MIS 4 to MIS 2	Roucoux et al. (2001, 2005)
		3381 water depth (m)			
94	MD95-2042 (Portugal)	37°43'N 10°12'W	Pollen	MIS 6 to MIS 2	Sánchez-Goñi et al. (1999, 2008)
		3146 water depth (m)			
95	MD95-2043 (Alborán sea)	36°08'N 2°37'W	Pollen	MIS 3–MIS 2	Sánchez-Goñi et al. (2002);
		1841 water depth (m)			Fletcher and Sánchez-Goñi (2008)
96	MD99-2331 (Galicia)	42°09'N 9°40'W	Pollen	MIS 5 to MIS 2	Sánchez-Goñi et al. (2005);
		2110 water			Naughton et al.

		depth (m)			(2007)
97	ODP 976	36°09'N	Pollen	MIS 54 to MIS 2	Combourieu-
	(Alborán sea)	4°08'W			Nebout et al.
		1107 water			(1999, 2002,
		depth (m)			2009); Bout-
					Roumazeilles et
					al. (2007);
98	SO75-6KL	37°56'N	Pollen	MIS 2	Boessenkool et
	(Portugal)	9°30'W			al. (2001)
		2181 water			
		depth (m)			

Highlights

- Pollen in hyaena coprolites from Vanguard Cave contribute to previous palaeoecological studies
- A detailed perspective of last Neanderthals environments is provided
- The geobiological repertoire indicate marked diversity
- Coastal platform with a vegetation mosaic in "Mediterranean savannah" biome

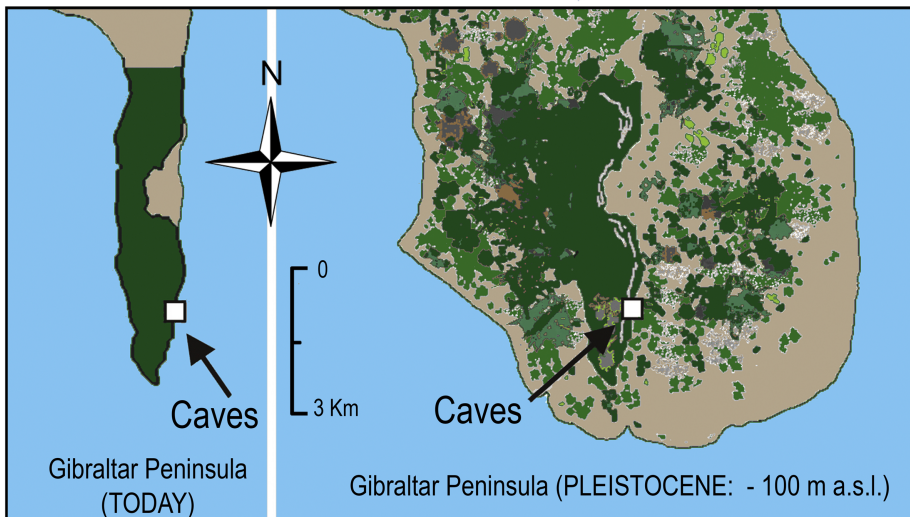
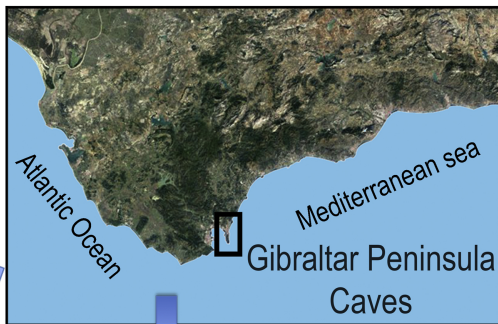


Figure 1

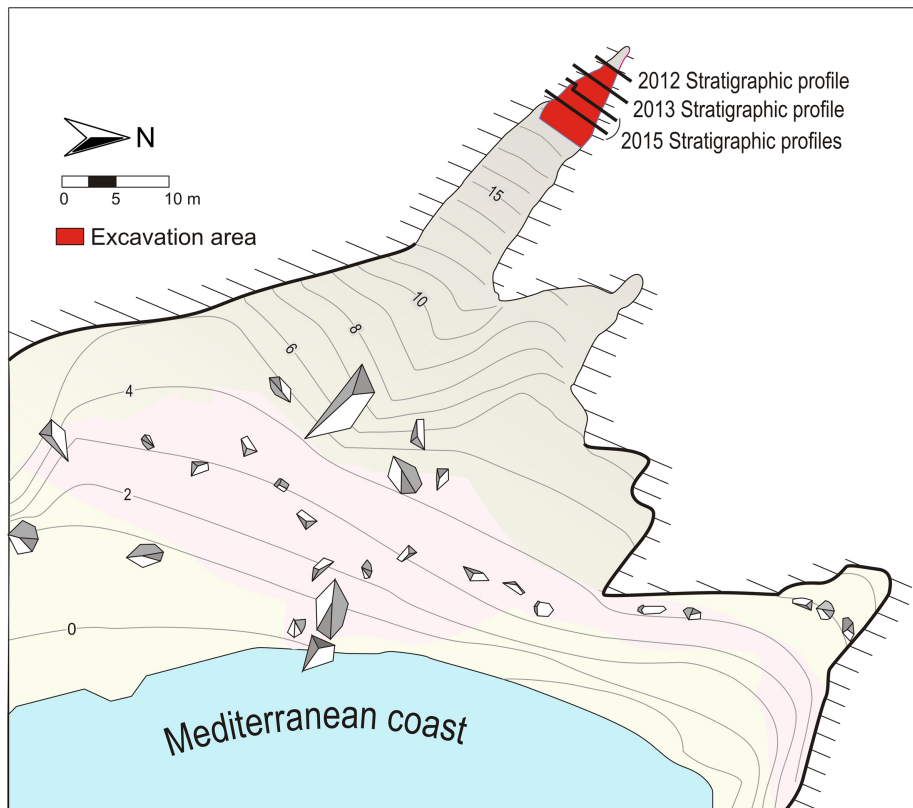


Figure 2




Figure 3

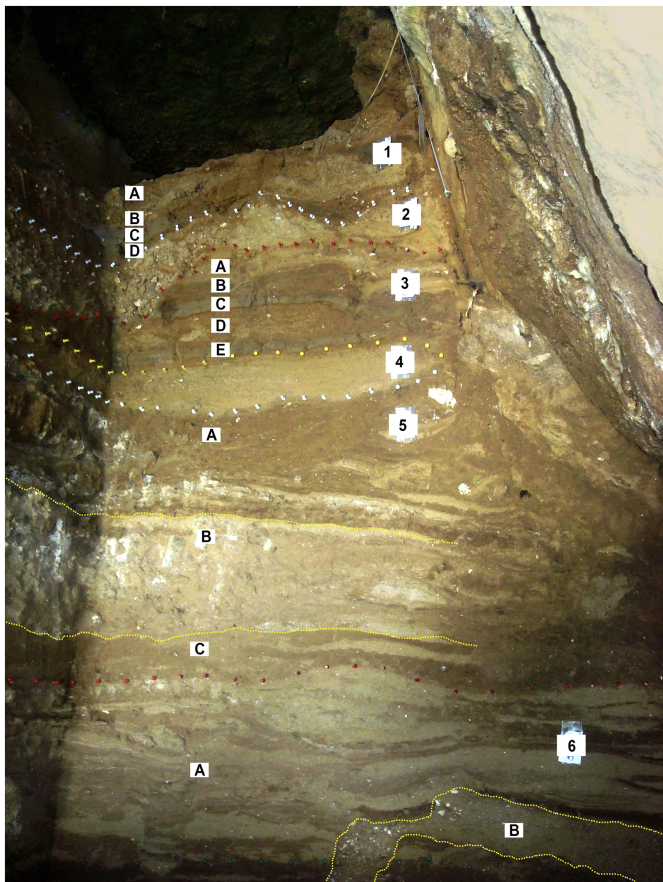


Figure 4




Figure 5

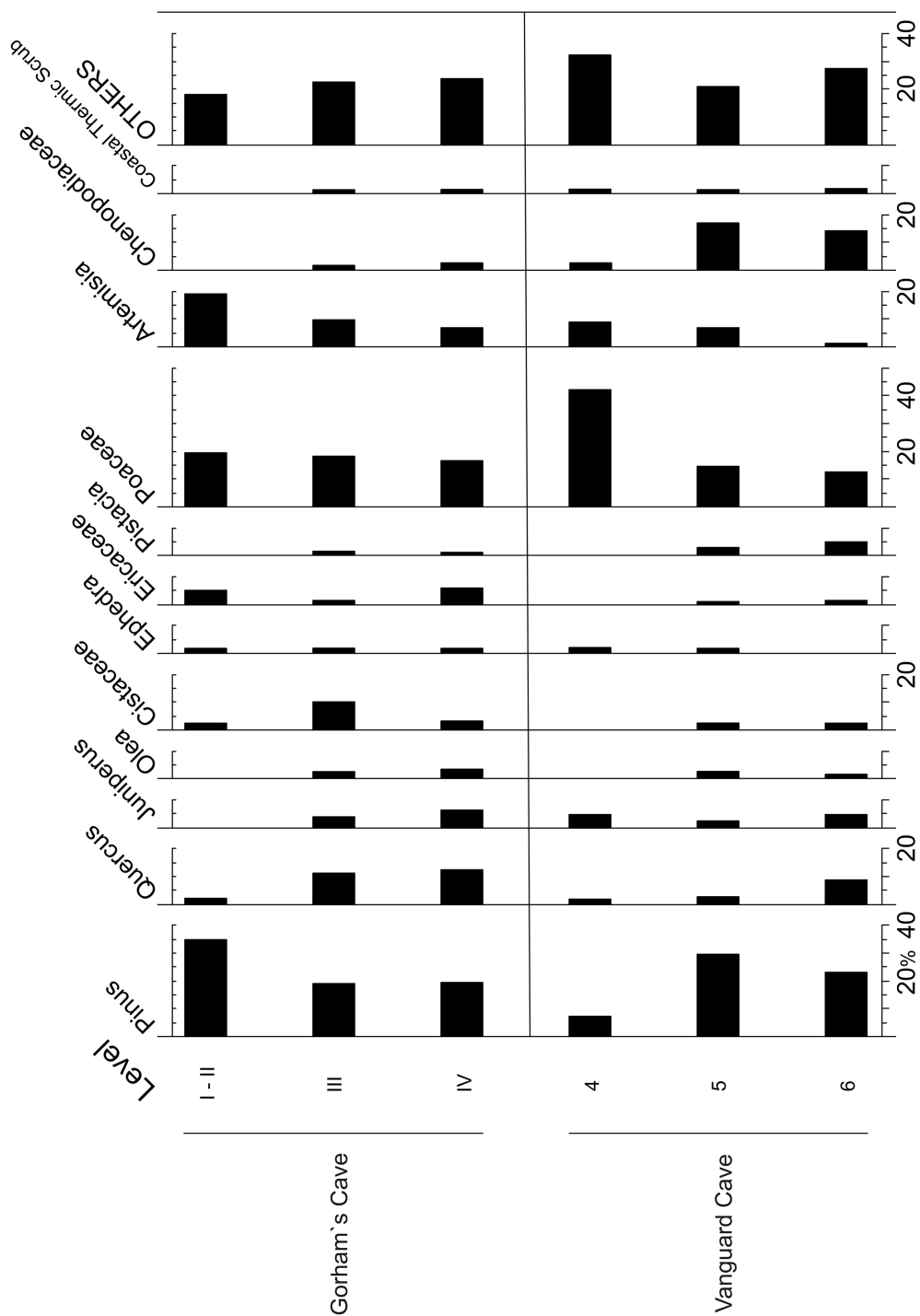


Figure 8

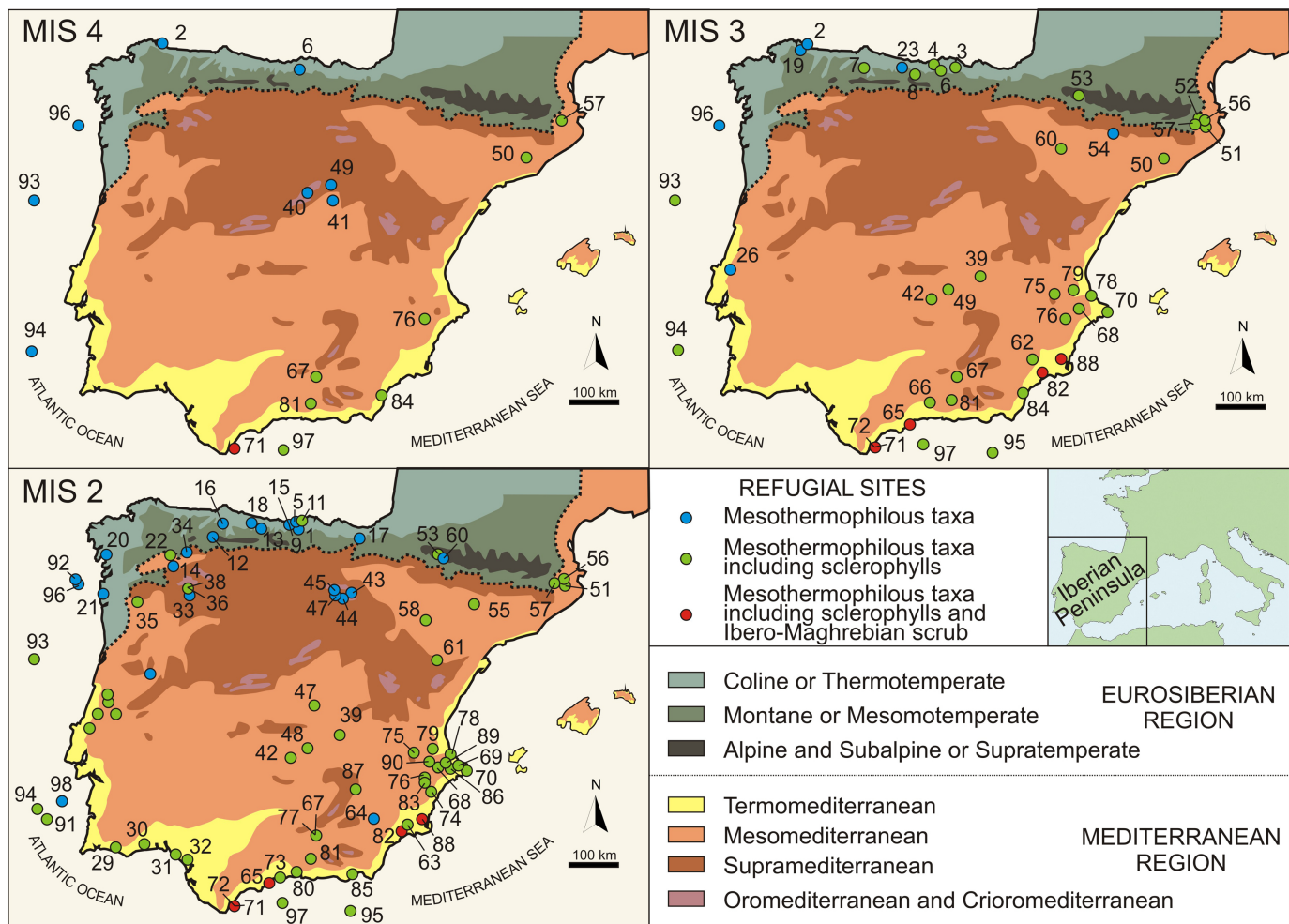


Figure 9